NOTICE!!

These documents have been scanned! Do not place un-scanned documents beneath this notice! Do not remove this notice from this file!

> GPO Jacket No. 560-102 Print Order 61540 Rise Business Services, LLC Job=AZ15 5/10/2019



Box Number = AZ15037



Claim Begin-End: AMC425083-AMC425084

1 Initial Receipt



United States Department of the Interior

Bureau of Land Management

LANDS/RECREATION & PLANNING ONE N CENTRAL AVE PHOENIX, AZ 85004 -2203 Phone: 602-417-9200



Receipt

2891758

Transaction #: 2978115

Date of Transaction: 10/23/2013

CUSTOMER:

STEVE KAROLYI

PO BOX 74353

NEW RIVER,AZ 85087-1006 US

LINE #	QTY	DESCRIPTION	REMARKS	UNIT PRICE	TOTAL
1	2.00	LOCATABLE MINERALS / MINING CLAIMS-NEW,UNADJUD, ONE OR MORE AUTH NOS / NEW MINING CLAIM LOCATION FEE \$34 CASES: AMC425083/\$34.00, AMC425084/ \$34.00		- n/a -	68.00
2	2.00	LOCATABLE MINERALS / MINING CLAIMS-NEW,UNADJUD, ONE OR MORE AUTH NOS / NEW MINING CLAIM PROCESSING FEE \$15 CASES: AMC425083/\$15.00, AMC425084/ \$15.00		- n/a -	30.00
3	2.00	LOCATABLE MINERALS / MINING CLAIMS-NEW,UNADJUD, ONE OR MORE AUTH NOS / NEW MINING CLAIM MAINT FEE \$140 CASES: AMC425083/\$140.00, AMC425084/ \$140.00		- n/a -	280.00
4		LOCATABLE MINERALS / MINING CLAIMS-NOT NEW-UNADJUD,ONE AUTH NO. ONLY / MINING CLAIM MONEY RECEIVED CASES: AMC425083/\$140.00	NEW ASSOC PLACER LOCATION	- n/a -	140.00
5	1.00	LOCATABLE MINERALS / MINING CLAIMS-NOT NEW-UNADJUD,ONE AUTH NO. ONLY / MINING CLAIM MONEY RECEIVED CASES: AMC418667/\$30.00	QCD - 3	- n/a -	30.00
	TOTAL: \$548.00				

	PAYMENT INFORMATION				
1	AMOUNT:	548.00	POSTMARKED:	N/A	
102	TYPE:	CHECK	RECEIVED:	09/30/2013	
	CHECK NO:	1520			
	11	KAROLYI, STEVE PO BOX 74353 NEW RIVER AZ 85087-1006 US			

	REMARKS	
TEMPORARY RECEIPT #184538		

This receipt was generated by the automated BLM Collections and Billing System and is a paper representation of a portion of the official electronic record contained therein.

NOTICE!!

These documents have been scanned! Do not place un-scanned documents beneath this notice! Do not remove this notice from this file!

> GPO Jacket No. 560-102 Print Order 61540 Rise Business Services, LLC Job=AZ15 5/10/2019



Box Number = AZ15037



Claim Begin-End: AMC425083-AMC425084

2 Correspondence





United States Department of the Interior

BUREAU OF LAND MANAGEMENT Arizona State Office

One North Central Avenue, Suite 800 Phoenix, Arizona 85004-4427 www.blm.gov/az/



OCT 2 0 2017

In Reply Refer To: 3800 (9200) RM AMC425083, AMC437272

FEDEX No. 7705 5401 3249

NOTICE

SUMMIT EXPONENTIAL LLC 3806A BLOOR ST W APT 1 TORONTO, ON M9B 6C2

This Notice Affects Those Claims

Shown in the Block Below.

AMC425083, AMC437272 MEGAN'S GOLD, SUMMIT GOLD

Maintenance Fee Waiver Held for Rejection

This office received the Maintenance Fee Waiver Certification (waiver) for the above listed mining claim(s). The waiver is not properly completed and does not meet the annual filing requirements.

In accordance with 43 Code of Federal Regulations (CFR) 3835.10, the name, address, and original signatures of all owners of the mining claim must be included on the waiver form. Please correct the discrepancy as noted below:

Although the submitted maintenance fee waiver contained an original signature, we do not know who signed the document. Please print the name of the person who signed the document and indicate in what capacity the person is signing for the company.

In order to correct the defect in the waiver, per 43 CFR 3835.93, you must provide this office with the requested information within 60 days of your receipt of this notice. If you are unable to provide this information, you have the option of paying the annual maintenance fee of \$155 per claim (\$155 per 20 acres for placer claims larger than 20 acres). If we do not receive the requested corrections or the maintenance fees within the 60 day time frame, the claim(s) will be declared forfeited and closed.

If additional information is required, please contact RéAnn Myers at 602-417-9413. Please include your AMC serial number(s) on all correspondence.

Sincerely,

Lucas Lucero

Deputy State Director

Lands, Minerals and Energy Division

Enclosure(s)

BUREAU OF LAND MANAGEMENT

Arizona State Office

FEDERAL EXPRESS SERVICE REQUEST (MUST be in the Mail Room no later than 2:30 P.M.)

From: ReAnn Myers	Phone: <u>602-417-9413</u> Date: <u>10/20/17</u>
Send To: (Do not send to a P.O. Box) Attention: For Silver Control Select from dropdown menu or enter address SUMMIT EXPONENTIAL LLC 3806 BLOOR ST W, APT 1 TORONTO, ONTARIO CANADA M9B 66	
Delivery Options (Select ONE):	Cash Value (if over \$100) \$
OVERNIGHT: (Cost Code is required for Fin	
First Overnight - Delivery by 8:00 or 8 Cost Code:	
Priority Overnight - Delivery by 10:30	am
Standard Overnight - Delivery by 3:00	pm
Saturday Delivery	
2 BUSINESS DAYS:	
Delivery by 4:30 pm in 2 <u>WORK</u> days.	
GROUND:	
For boxes weighing more than 15 poun	ds.
Contents/Comments/Other Specifications:	
.5 (D \$5.80	
Tracking Number(s):	
7705 5401 3249	PHOENIX, ARIZONA
	14 5 9 10 100 F
	BLM AZ STAJE OFFICE
	BLM AZ STATE OFFICE



FedEx ® Tracking

Ship date: Fri 10/20/2017	•	•••	Actual delivery: Mon 10/23/2017 2:08 pm
PHOENIX, AZ US		Delivered Signature release on file	TORONTO, ON CA
Travel History			
▲ Date/Time	Activity		Location
= 10/23/201	7 - Monday		
2:08 pm	Delivered		TORONTO, ON
		vered to recipient address - release a	
9:33 am	On FedEx vehicle for delivery		MISSISSAUGA, ON
9:02 am	At local FedEx facility		MISSISSAUGA, ON
5:09 am	International shipment release	- Import	MISSISSAUGA, ON
- 10/22/201	7 - Sunday		
9:10 pm	At destination sort facility		MISSISSAUGA, ON
7:35 pm	In transit		MEMPHIS, TN
6:24 pm	Departed FedEx location		MEMPHIS, TN
3:13 pm	In transit		MEMPHIS, TN
1:22 pm	In transit		MEMPHIS, TN
10:00 am	Arrived at FedEx location		MEMPHIS, TN
- 10/21/2017	7 - Saturday		
10:04 pm	At local FedEx facility		PHOENIX, AZ
6:05 pm	Left FedEx origin facility		PHOENIX, AZ
- 10/20/2017	7 - Friday		
6:58 pm	At FedEx origin facility		PHOENIX, AZ
4:24 pm	Picked up		PHOENIX, AZ
3:47 pm	Shipment information sent to Fe	edEx	
Shipment Fac	ts		
Tracking Numbe	r 770554013249	Service	FedEx International Economy
Weight	0.5 lbs / 0.23 kgs	Delivered To	Residence
Total pieces	1	Total shipment weig	ht 0.5 lbs / 0.23 kgs
Terms	Shipper	Shipper reference	ReAnn Myers
Packaging	FedEx Envelope	Special handling	Deliver Weekday, Residential
Standard transit	10/24/2017 by 8:00 pm	section	Delivery

OUR COMPANY

About FedEx

Our Portfolio

Investor Relations

Careers

FedEx Blog

Corporate Responsibility

Newsroom

Contact Us



United States Department of the Interior

BUREAU OF LAND MANAGEMENT Arizona State Office One North Central Avenue, Suite 800 Phoenix, Arizona 85004-4427 www.blm.gov/az/



FEB 2 6 2015

In Reply Refer To: 3800 (9310) PB AMC42504<mark>5, AMC425083</mark>

CERTIFIED MAIL - RETURN RECEIPT REQUESTED No. 7014 0150 0000 5423 1630

DECISION

MELODY ANN KIEFER PAUL KIEFER 218 S ALLEN AVE REPUBLIC, MO 65738-2098

The block below contains a list of the claims

affected.

AMC425045, AMC425084 GOLDEN EAGLE #1, GOLD TREASURE #4

MINING CLAIMS DECLARED FORFEIT

The mining claims listed above have been declared forfeit for failure to file the required Notice of Intent to Hold (NOI) on or before December 30, 2014.

A small miner's maintenance fee waiver certification was filed for these claims for the 2015 assessment year, which began on September 1, 2014. Therefore, pursuant to regulations found at 43 CFR 3835.15 and 3835.31, an NOI must have been filed on or before December 30, 2014, along with a \$10 processing fee per claim. Failure to timely file this NOI and fee constitutes a forfeiture of the claims (43 CFR 3835.91).

Reclamation Requirements

You are required to reclaim all areas disturbed by your activities on lands encompassed by your mining claim(s) and/or site(s). After you complete the reclamation, you must notify the authorized officer of the appropriate surface managing agency so that the authorized officer may conduct a final site inspection and determine whether you may be released from liability. If you fail to reclaim the land to the satisfaction of the authorized officer, the surface management agency may cite you for noncompliance under its surface management regulations.

For land administered by the Bureau of Land Management (BLM), if you fail to reclaim the land to the satisfaction of the authorized officer as required in 43 CFR Subpart 3809, BLM will issue an order of noncompliance under 43 CFR 3809.601(a). If you fail to comply with the noncompliance

order, BLM may take further action under 43 CFR 3809.604. Failure to conduct reclamation is a prohibited act that may subject you to criminal penalties. See 43 CFR 3809.605(h) and 43 CFR 3809.700.

Appeal Procedures

This decision may be appealed to the Interior Board of Land Appeals, Office of the Secretary, in accordance with the regulations contained in 43 CFR, Part 4 and the enclosed Form 1842-1. If an appeal is taken, your notice of appeal must be filed in this office (at the above address) within 30 days from receipt of this decision. The appellant has the burden of showing that the decision appealed from is in error.

If you wish to file a petition pursuant to regulation 43 CFR 4.21 (58 FR 4939, January 19, 1993) for a stay of the effectiveness of this decision during the time that your appeal is being reviewed by the Board, the petition for a stay must accompany your notice of appeal. A petition for a stay is required to show sufficient justification based on the standards listed below. Copies of the notice of appeal and petition for a stay **must** also be submitted to each party named in this decision and to the Interior Board of Land Appeals and to the appropriate Office of the Solicitor (see 43 CFR 4.413) at the same time the original documents are filed with this office. If you request a stay, you have the burden of proof to demonstrate that a stay should be granted.

Standards for Obtaining a Stay

Except as otherwise provided by law or other pertinent regulation, a petition for a stay of a decision pending appeal shall show sufficient justification based on the following standards:

- (1) The relative harm to the parties if the stay is granted or denied,
- (2) The likelihood of the appellant's success on the merits,
- (3) The likelihood of immediate and irreparable harm if the stay is not granted, and
- (4) Whether the public interest favors granting the stay.

Please include your AMC serial number(s) on all correspondence. If additional information is required, please contact Pauline Brown at 602-417-9360.

Sincerely,


Rebecca Heick

Acting Deputy State Director Lands and Minerals Division

Kebecca Heick

Enclosure

SENDER: COMPLETE THIS SECTION COMPLETE THIS SECTION ON DELIVERY Complete items 1, 2, and 3. Also complete Signature item 4 if Restricted Delivery is desired. ☐ Agent Print your name and address on the reverse ☐ Addressee so that we can return the card to you. C. Date of Delivery Attach this card to the back of the mailpiece, or on the front if space permits. delivery address different from item 1? 1. Article Addressed to: If YES, enter delivery address below: MELODY ANN KIEFER, PAUL KIEFER 2015 MAR 10 P 3: 09 218 S ALLEN AVE REPUBLIC MO 65738-2098 ADJ/PB/AMC425045, AMC425083 3. Service Type ☐ Certified Mail® ☐ Priority Mail Express™ ☐ Registered ☐ Return Receipt for Merchandise ☐ Insured Mail ☐ Collect on Delivery 4. Restricted Delivery? (Extra Fee) ☐ Yes 2. Article Number 7014 0150 0000 5423 1630 (Transfer from service label) PS Form 3811, July 2013 **Domestic Return Receipt**



NOTICE!!

These documents have been scanned! Do not place un-scanned documents beneath this notice! Do not remove this notice from this file!

> GPO Jacket No. 560-102 Print Order 61540 Rise Business Services, LLC Job=AZ15 5/10/2019



Box Number = AZ15037



Claim Begin-End: AMC425083-AMC425084

3 Transfers



When recorded please return to: Dennis Foster George Watson 1304 Yehuh #3 St North Bonneville, WA 98639-4657

QUITCLAIM DEED

THIS QUITCLAIM DEED, Executed this 18th day of October 2013, by first parties Shawn Deters and Tina Deters whose address is 32151 S. Maggie Mine Rd., Black Canyon City, Az 85324 to second parties, Dennis Foster and George Watson whose address is 1304 Yehuh #3 St., North Bonneville, WA 98639-4657.

WITNESSETH, that the said first party, for good consideration and for the sum of \$10.00 paid by the second party, the receipt hereby acknowledged, does hereby remise, release and quitclaim unto the second party forever, all the right, title, interest and claim which the first party has in and to the following described placer mining claims, in the County of La Paz, State of Arizona, to wit:

AMC #405332 Gold Camp Draw

Exempt per ARS 11-1134 A6

In WITNESS WHEREOF, the said first party has signed and sealed these presents the day and year first above written.

Signed, sealed and delivered:

State of Arizona

} Arizona

County of

} Maricopa

On this $\frac{29}{2}$ day of October, 2013 before me Tina Deters personally appeared, and proved to me on the basis of satisfactory evidence to be the person whose name is subscribed to the within instrument and acknowledged to me that he executed the same in his authorized capacity, and that his signature on the instrument the person, or the entity upon behalf of which the person acted, executed the instrument.

ACKNOWLEDGED by my hand and official notary seal.

Signature

PATRICIA BALTZER
Notary Public - Arizona
Yavapai County
My Comm. Expires Oct 15, 2016

X

Shawn Deters

On this day of October, 2013 before me Shawn Deters personally appeared, and proved to me on the basis of satisfactory evidence to be the person whose name is subscribed to the within instrument and acknowledged to me that he executed the same in his authorized capacity, and that his signature on the instrument the person, or the entity upon behalf of which the person acted, executed the instrument.

ACKNOWLEDGED by my hand and official notary seal.

Signature

My C

PATRICIA BALTZER Notary Public - Arizona Yavapai County Comm. Expires Oct 15, 2016

PHOENIX, AZ

B.L.M. AZ STATE OFFICE

When recorded please return to: Porsha Fisher 6325 N. 41st Dr. Phoenix, AZ 85019-1408

QUITCLAIM DEED

THIS QUITCLAIM DEED, Executed this 14th day of October 2013, by first parties Steve Karolyi whose address is P.O. Box 74353, Phoenix, AZ 85087, to second party Porsha Fisher whose address is 6325 N 41st Dr., Phoenix, AZ 85019-1408.

WITNESSETH, that the said first party, for good consideration and for the sum of \$10.00 paid by the second party, the receipt hereby acknowledged, does hereby remise, release and quitclaim unto the second party forever, all the right, title, interest and claim which the first party has in and to the following described lode mining claims, in the County of Maricopa, State of Arizona, to wit:

AMC # 418582 Black Pearl #18

Exempt per ARS 11-1134 A6

In WITNESS WHEREOF, the said first party has signed and sealed these presents the day and year first above written.

Signed, sealed and delivered:

PHOENIX
State of Arizona
County of

On this day of October 2013 before we should be sealed and delivered:


PHOENIX
AZSTATED
THE CENTRE OF T

On this _____ day of October, 2013 before me Steve Karolyi, personally appeared, and proved to me on the basis of satisfactory evidence to be the person whose name is subscribed to the within instrument and acknowledged to me that he executed the same in his authorized capacity, and that his signature on the instrument the person, or the entity upon behalf of which the person acted, executed the instrument.

ACKNOWLEDGED by my hand and official notary seal.

Signature

NOV 2 7 2010 | BY: pm



When recorded please return to: Danny Buckner 7380 S. 69th E. Ave Tulsa, OK 74133

QUITCLAIM DEED

THIS QUITCLAIM DEED, Executed this 9^{th} day of October 2013, by first party Steve Karolyi whose address is P.O Box 74353, Phoenix, Az 85087 to second party Danny Buckner whose address is x 7380 S. 69^{th} E. Ave., Tulsa, OK 74133.

WITNESSETH, That the said first party, for good consideration and for the sum of \$10.00 paid by the second party, the receipt hereby acknowledged, does hereby remise, release and quitclaim unto the second party forever, all the right, title, interest and claim which the first party has in and to the following described lode mining claim, in the County of Maricopa, State of Arizona, to wit:

AMC # 420464 Midway Gold #3

Exempt per ARS 11-1134 A6

In WITNESS WHEREOF, the said first party has signed and sealed these presents the day and year first above written.

Signed, sealed and delivered:

PHOENIX.

State of Arizona

Arizona

County of

Arizona

Arizona

Arizona

State of Arizona

Arizona

Arizona

On this day of October, 2013 before me Steve Karolyi personally appeared, and proved to me on the basis of satisfactory evidence to be the person whose name is subscribed to the within instrument and acknowledged to me that he executed the same in his authorized capacity, and that his signature on the instrument the person, or the entity upon behalf of which the person acted, executed the instrument.

ACKNOWLEDGED by my hand and official notary seal.

Signature

When recorded please return to: Edith Silverharbour 3806A Bloor Str W Toronto, Ontario M9B 6C2 Canada

QUITCLAIM DEED

THIS QUITCLAIM DEED, Executed this 3rd day of October 2013, by first party Steve Karolyi whose address is P.O. Box 74353, Phoenix, AZ 85087, to second party Summit Exponential LLC., whose address is 442 Court St. Elko, NV 89801.

WITNESSETH, that the said first party, for good consideration and for the sum of \$10.00 paid by the second party, the receipt hereby acknowledged, does hereby remise, release and quitclaim unto the second party forever, all the right, title, interest and claim which the first party has in and to the following described lode mining claim, in the County of La Paz, State of Arizona, to wit:

AMC #425083 Megans Gold

Exempt per ARS 11-1134 A6

In WITNESS WHEREOF, the said first party has signed and sealed these presents the day and year first above written.

State of Arizona
County of

Signed, sealed and delivered:

PHOENIX. AZ STATE OFFICE

State of Arizona

County of

Arizona

County of

PHOENIX. AZ STATE OFFICE

PHOENIX. AZ STATE OFFICE

PHOENIX. AZ STATE OFFICE

State of Arizona

County of

PHOENIX. AZ STATE OFFICE

PHOENIX. AZ STATE OFFICE

PHOENIX. AZ STATE OFFICE

State of Arizona

County of

PHOENIX. AZ STATE OFFICE

State of Arizona

County of

PHOENIX. AZ STATE OFFICE

State of Arizona

County of

PHOENIX. AZ STATE OFFICE

STATE OF

On this _____day of October, 2013 before me Steve Karolyi personally appeared, and proved to me on the basis of satisfactory evidence to be the person whose name is subscribed to the within instrument and acknowledged to me that he executed the same in his authorized capacity, and that his signature on the instrument the person, or the entity upon behalf of which the person acted, executed the instrument.

ACKNOWLEDGED by my hand and official notary seal.

Signature

NOV 2 7 20/3 By: Mm

When recorded please return to: William Ellis 3261 Desert Dr, Box 2773 Camp Verde, AZ 86322

QUITCLAIM DEED

THIS QUITCLAIM DEED, Executed this 30th day of September 2013 by first party Steve Karolyi, whose address is P.O. Box 74353, Phoenix, AZ 85087, to second party William Ellis whose address is 3261 Desert Dr., Box 2773., *Camp Verde, AZ 86322.

WITNESSETH, that the said first party, for good consideration and for the sum of \$10.00 paid by the second party, the receipt hereby acknowledged, does hereby remise, release and quitclaim unto the second party forever, all the right, title, interest and claim which the first party has in and to the following described lode mining claim, in the County of La Paz, State of Arizona, to wit:

AMC # 423623 Patriot Gold #2

Exempt per ARS 11-1134 A6

In WITNESS WHEREOF, the said first party has signed and sealed these presents the day and year first above written.

Signed, sealed and delivered:

PHOENIX. AZ STATE OF FIG.

State of Arizona
County of

Arizona
County of

ARECEIVED

ARECEIVED

AZ STATE OF FIG.

On this $\frac{2}{8}$ day of October, 2013 before me Steve Karolyi personally appeared, and proved to me on the basis of satisfactory evidence to be the person whose name is subscribed to the within instrument and acknowledged to me that he executed the same in his authorized capacity, and that his signature on the instrument the person, or the entity upon behalf of which the person acted, executed the instrument.

ACKNOWLEDGED by my hand and official notary seal.

Signature

PATRICIA BALTZER
Notary Public - Arizona
Yavapai County
My Comm. Expires Oct 15, 2016

1 not

When recorded please return to: Patrick Yeck 9607 Sun Pointe Drive Boynton Beach, FL 33437

QUITCLAIM DEED

THIS QUITCLAIM DEED, Executed this 10th day of October 2013, by first parties Steve Karolyi whose address is P.O. Box 74353, Phoenix, AZ 85087, to second party Patrick Yeck whose address is 9607 Sun Pointe Dr., Boynton Beach, FL 33437.

WITNESSETH, that the said first party, for good consideration and for the sum of \$10.00 paid by the second party, the receipt hereby acknowledged, does hereby remise, release and quitclaim unto the second party forever, all the right, title, interest and claim which the first party has in and to the following described lode mining claim, in the County of Maricopa, State of Arizona, to wit:

AMC # 420466 Red Hills Gold #1

Exempt per ARS 11-1134 A6

In WITNESS WHEREOF, the said first party has signed and sealed these presents the day and year first above written.

Signed, sealed and delivered:

PHOENIX. AZ STATEO OF THE COUNTY OF THE C

On this _____ day of October, 2013 before me Steve Karolyi, personally appeared, and proved to me on the basis of satisfactory evidence to be the person whose name is subscribed to the within instrument and acknowledged to me that he executed the same in his authorized capacity, and that his signature on the instrument the person, or the entity upon behalf of which the person acted, executed the instrument.

ACKNOWLEDGED by my hand and official notary seal.

Signature

When recorded please return to: **Paul Kiefer** Melody Ann Kiefer 218 S. Allen Ave. Republic, MO 65738-2098

QUITCLAIM DEED

THIS QUITCLAIM DEED, Executed this 13th day of January, 2013, by first parties Steve Karolyi and Tina Deters whose address is P.O. Box 74353, Phoenix, AZ 85087, to second parties, Paul Kiefer and Melody Ann Kiefer 🗡 whose address is 218 S. Allen Ave., Republic, MO 65738-2098.

WITNESSETH, that the said first party, for good consideration and for the sum of \$10.00 paid by the second party, the receipt hereby acknowledged, does hereby remise, release and quitclaim unto the second party forever, all the right, title, interest and claim which the first party has in and to the following described placer mining claim, in the County of La Paz, State of Arizona, to wit:

AMC # 425084 Gold Treasure #4

Exempt per ARS 11-1134 A6

In WITNESS WHEREOF, the said first party has signed and sealed these presents the day and year first above written.

Signed, sealed and delivered:

Steve Karolyi

State of Arizona

County of

} Arizona

On this day of October, 2013 before me Steve Karolyi and Tina Deters personally appeared, and proved to me on the basis of satisfactory evidence to be the person whose name is subscribed to the within instrument and acknowledged to me that he executed the same in his authorized capacity, and that his signature on the instrument the person, or the entity upon behalf of which the person acted, executed the instrument.

ACKNOWLEDGED by my hand and official notary seal.

Signature

When recorded please return to: Paul Kiefer Melody Ann Kiefer 218 S. Allen Ave. Republic, MO 65738-2098

QUITCLAIM DEED

(DUPLICATE)

THIS QUITCLAIM DEED, Executed this 2nd day of October, 2013, by first parties Steve Karolyi and Tina Deters whose address is P.O. Box 74353, Phoenix, AZ 85087, to second parties, Paul Kiefer and Melody Ann Kiefer whose address is 218 S. Allen Ave., Republic, MO 65738-2098.

WITNESSETH, that the said first party, for good consideration and for the sum of \$10.00 paid by the second party, the receipt hereby acknowledged, does hereby remise, release and quitclaim unto the second party forever, all the right, title, interest and claim which the first party has in and to the following described placer mining claim, in the County of La Paz, State of Arizona, to wit:

AMC # 425084 Gold Treasure #4

Exempt per ARS 11-1134 A6

In WITNESS WHEREOF, the said first party has signed and sealed these presents the day and year first above written.

Signed, sealed and delivered:

Steve Karolyi

State of Arizona

County of

\ Arizona

} Maragai

On this day of November, 2013 before me Steve Karolyi and Tina Deters personally appeared, and proved to me on the basis of satisfactory evidence to be the person whose name is subscribed to the within instrument and acknowledged to me that he executed the same in his authorized capacity, and that his signature on the instrument the person, or the entity upon behalf of which the person acted, executed the instrument.

ACKNOWLEDGED by my hand and official notary seal.

Signature

When recorded please return to: Kris Boger Dawson Boger 352 Arrowbird Ave North Las Vegas, NV 89031-1312

QUITCLAIM DEED

THIS QUITCLAIM DEED, Executed this 18th day of July, 2013, by first parties Steve Karolyi and Tina Deters whose address is P.O. Box 74353, Phoenix, AZ 85087, to second parties Kris Boger and Dawson Boger whose address is 352 Arrowbird Ave., North Las Vegas, NV 89031-1312.

WITNESSETH, that the said first party, for good consideration and for the sum of \$10.00 paid by the second party, the receipt hereby acknowledged, does hereby remise, release and quitclaim unto the second party forever, all the right, title, interest and claim which the first party has in and to the following described placer mining claims, in the County of La Paz, State of Arizona, to wit:

AMC # 402302 Gold Pass #7

Exempt per ARS 11-1134 A6

In WITNESS WHEREOF, the said first party has signed and sealed these presents the day and year first above written.

Signed, sealed and delivered:

Steve Karolyi

OCT 29

PHOENX
State of Arizona
County of

Arizona

County of

Arizona

County of

Cou

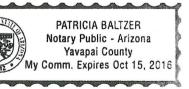
On this day of October, 2013 before me Steve Karolyi and Tina Lilly, personally appeared, and proved to me on the basis of satisfactory evidence to be the person whose name is subscribed to the within instrument and acknowledged to me that he executed the same in his authorized capacity, and that his signature on the instrument the person, or the entity upon behalf of which the person acted, executed the instrument.

ACKNOWLEDGED by my hand and official notary seal.

Signature

2 nott





United States Department of the Interior Bureau of Land Management

Receipt

LANDS/RECREATION & PLANNING ONE N CENTRAL AVE PHOENIX, AZ 85004 -2203 Phone: 602-417-9200

No:

2899922

Transaction #: 2986534

Date of Transaction: 10/29/2013

CUSTOMER:

STEVE KAROLYI PO BOX 74353

PHOENIX,AZ 85087-1006 US

LINE #	QTY	DESCRIPTION	REMARKS	UNIT PRICE	TOTAL
1	12.00	LOCATABLE MINERALS / MINING CLAIMS-NEW,UNADJUD, ONE OR MORE AUTH NOS / NEW MINING CLAIM LOCATION FEE \$34 CASES: AMC425284/\$34.00, AMC425285/\$34.00, AMC425286/\$34.00, AMC425287/\$34.00, AMC425288/\$34.00, AMC425288/\$34.00, AMC425291/\$34.00, AMC425290/\$34.00, AMC425291/\$34.00, AMC425292/\$34.00, AMC425293/\$34.00, AMC425294/\$34.00, AMC425295/\$34.00		- n/a -	408.00
2	12.00	LOCATABLE MINERALS / MINING CLAIMS- NEW,UNADJUD, ONE OR MORE AUTH NOS / NEW MINING CLAIM PROCESSING FEE \$20 CASES: AMC425284/\$20.00, AMC425285/\$20.00, AMC425286/\$20.00, AMC425287/\$20.00, AMC425288/\$20.00, AMC425289/\$20.00, AMC425290/\$20.00, AMC425291/\$20.00, AMC425292/\$20.00, AMC425293/\$20.00, AMC425294/\$20.00, AMC425295/\$20.00		- n/a -	240.00
3	12.00	LOCATABLE MINERALS / MINING CLAIMS-NEW, UNADJUD, ONE OR MORE AUTH NOS / NEW MINING CLAIM MAINT FEE \$140 CASES: AMC425284/\$140.00, AMC425285/\$140.00, AMC425286/\$140.00, AMC425287/\$140.00, AMC425288/\$140.00, AMC425289/\$140.00, AMC425290/\$140.00, AMC425291/\$140.00, AMC425292/\$140.00, AMC425293/\$140.00, AMC425294/\$140.00, AMC425295/\$140.00		- n/a -	1680.00
4	1.00	LOCATABLE MINERALS / MINING CLAIMS-NOT NEW-UNADJUD,ONE AUTH NO. ONLY / MINING CLAIM MONEY RECEIVED	TRF - 11	- n/a -	110.00

CASES: AMC405332/\$110.00		
	TOTAL:	\$2,438.00

PAYMENT INFORMATION					
1	AMOUNT:	2438.00	POSTMARKED:	N/A	
	TYPE:	CHECK	RECEIVED:	10/29/2013	
100	CHECK NO:	1526			
		KAROLYI, STEVE PO BOX 74353 PHOENIX AZ 85087-1006 US			

REMARKS	

This receipt was generated by the automated BLM Collections and Billing System and is a paper representation of a portion of the official electronic record contained therein.

NOTICE!!

These documents have been scanned! Do not place un-scanned documents beneath this notice! Do not remove this notice from this file!

GPO Jacket No. 560-102 Print Order 61540 Rise Business Services, LLC Job=AZ15 5/10/2019



Box Number= AZ15037



Claim Begin-End: AMC425083-AMC425084

4 Miscellaneous



AS ESSUMENTS FRUIE

NOTICE!!

These documents have been scanned! Do not place un-scanned documents beneath this notice! Do not remove this notice from this file!

GPO Jacket No. 560-102 Print Order 61540 Rise Business Services, LLC Job=AZ15 5/10/2019



Box Number = AZ15037



Claim Begin-End: AMC425083-AMC425084

5 Annual Filings



Form 3830-2 (January 2017)

UNITED STATES DEPARTMENT OF THE INTERIOR BUREAU OF LAND MANAGEMENT



and ending on September 1,

FORM APPROVED
OMB NO. 1004-0114
Expires: January 31, 2020

MAINTENANCE FEE WAIVER CERTIFICATION

SEE INSTRUCTIONS ON PAGE 2

1. This small miner waiver is filed for the assessment year beginning on September 1,

2. The undersigned and all related parties owned ten or fewer mining claims, mill, or tunnel sites located to the control of t	ed and maintained of	on Federal lands in the Un	ited States
of America on September 1, 3. The undersigned have performed the assessment work required by law for each mining claim listed p	orior to filing this w	aiver and understand that	by filing this form,
the undersigned must file an affidavit of assessment work with the Bureau of Land Management (BL	M) by the December	er 30th following the filing	g of this waiver.
4. The undersigned understand that if the assessment work obligation has not yet come due under 30 U a notice of intent to hold reciting this condition must be recorded by the December 30th following th			nent year only),
5. The undersigned understand that mill and tunnel sites may also be listed on this waiver and be waive	ed from payment of	the maintenance fee, and	hat a notice of
intent to hold for these sites is required to be filed with the BLM by the December 30th following the 6. The undersigned understand and acknowledge that pursuant to 43 U.S.C. 1212 and 18 U.S.C. 1001,			fraudulent
document with the BLM may result in a fine of up to \$250,000, a prison term not to exceed five year		ing of a faise, fictitious, of	iraudulent
7. The mining claims, mill or tunnel sites for which this waiver from payment of the maintenance fees	is requested are:		
CLAIM OR SITE NAME	BLM REC	CORDATION SERIAL	NUMBER
1. MEGAN'S GOLD	BLM	425083	1
2. BOOT FACK	BLM	405327	- 640
3. SUMMIT GOLD	BLM	407272	= 483727
4. FREE GOLD A	BLM	405335	405535
5.			
6.		2	
7.		- 5	No.
8.		. 2	1
9.		= 1	
10.		c N	
THE OF THE PROPERTY OF THE PRO	00500	> = 1012	IFP .
The owner(s) (claimants) of the above mining claims and sites are: JADE SU HOLDING		1 -600	1
WORLING.		(MEGAN SIL VERH	O PROUD
OFIDE 300003 HOLD 10003 111-1		er's Signature)	1) LBOVE
(Owner's Name - Please Print)	ALVA. O	ox 1 Concord	V177V3
To the control of the		(State)	(Zip Code)
COEDITH (Swier's Mailing Address) BOUR SUMMIT	(City)	(State)	(Zip Code)
CLARACTE EXPONENTIAL EN 110	Silver	40 lour	SILVER
(Owner's Name - Please Print)		er's Signature)	K17
2041 ARRAUSMITH DR. UNIT 308A O	TTAINING	DA/ CAMAD	2 21/2
Jan Herry House	(City)	(State)	(Zip Code)
(Owner 3 Maning / Nations)			
(Owner's Name - Please Print)	(Owne	er's Signature)	
(Owner's Mailing Address)	(City)	(State)	(Zip Code)
THEREN			
(Owner's Name - Please Print)	(Own	er's Signature)	
2 821160			
and the second s	(City)	(State)	(Zip Code)
(Continued on page 2) RV-			

(Owner's Name - Please Print)	(Own	ner's Signature)	
(Owner's Mailing Address)	(City)	(State)	(Zip Code)
(Owner's Name - Please Print)	(Own	ner's Signature)	
(Owner's Mailing Address)	(City)	(State)	(Zip Code)
(Owner's Name - Please Print)	(Own	ner's Signature)	
(Owner's Mailing Address)	(City)	(State)	(Zip Code)
(Owner's Name - Please Print)	(Owner's Signature)		
(Owner's Mailing Address)	(City)	(State)	(Zip Code)

18 U.S.C. 1001 and 43 U.S.C. 1212 make it a crime for any person knowingly and willfully to make to any department or agency of the United States any false, fictitious or fraudulent statements or representations as to any matter within its jurisdiction.

INSTRUCTIONS

- 1. This certification is made under the provisions of 43 U.S.C. § 1744 and 30 U.S.C. §28-28k and the regulations thereunder (43 CFR Part 3830).
- 2. The claimant(s) must fill in the dates in paragraph 1 for the beginning and ending of the assessment year for which this waiver is sought.
- 3. The claimant(s) must fill in the date in paragraph 2 for the beginning of the assessment year for which this waiver is sought.
- 4. All claim and site names and BLM serial numbers must be listed for the mining claims, mill sites, and tunnel sites for which the waiver is sought.
- 5. All owners of the mining claims, mill sites, and tunnel sites and their addresses must be given.
- 6. This waiver form must be signed by all the claimants or their designated agent, in original form. If an agent is designated, a notarized designation of agent, signed by all of the claimants with proper address given, must be submitted with this waiver.
- 7. This form must be filed no later than September 1st for the upcoming assessment year in the BLM State Office where the mining claims or sites are recorded, or the waiver cannot be granted by the BLM. (Example: To obtain a waiver for the assessment year 2012, which begins on September 1, 2011, you must qualify for and file for a waiver no later than September 1, 2011, in the proper BLM State Office.)
- 8. For all mining claims which require assessment work, you must record an affidavit of labor on or before the December 30th immediately following the filing of this waiver. For all other mining claims or sites waived, you must record a notice of intent to hold on or before the December 30th immediately following the filing of this waiver.
- 9. Mill and tunnel sites may also be listed on this waiver and be waived from payment of the maintenance fee. A notice of intent to hold for these sites is required to be filed by the December 30th following the filing of this waiver.

ELM, TOTA AUG 12 P 2: 16
ANOLUM AUG 12 P 2: 16

FOR OFFICIAL USE ONLY

425083

page 2)

DEPARTMENT OF THE INTERIOR BUREAU OF LAND MANAGEMENT

1. This small miner waiver is filed for the assessment year beginning on September 1,

(Owner's Mailing Address)

inued on page 2)

Form 3830-2

(January 2017

(142

and ending on September 1,

MAINTENANCE FEE WAIVER CERTIFICATION

FORM APPROVED OMB NO. 1004-0114 Expires: January 31, 2020

SEE INSTRUCTIONS ON PAGE 2

TEDEN	(Owner's Signature)			
(Owner's Maining Address)	(State) (Zip Code)			
(Owner's Name - Please Print) (Owner's Mailing Address)	(Owner's Signature) (City) (State) (Zip Code)			
	T T			
(Critici o Francisco)				
(Owner's Mailing Address)	City) (State) (Zip Code)			
(Owner's Name - Please Print) (Owner's Name - Please Print) (Owner's Name - Please Print)	TTA(UAO) CANDEN SOLO			
COMMIT EXPONENTIAL LL MEMINA, With	(Owner's Signature) = 5 121 =			
* APONENTIAL CO.	Color (CEDUTH			
	City) (State) (Zip Code)			
ON ARROWSMITH DRIUNIT 308A OTT	AWA, ON CANADA KIFTÝT			
(Owner's Name - Please Print)	(Owner's Signature)			
FADE SUCCESS HOLDINGS IN TYPING				
HOLDING				
The owner(s) (claimants) of the above mining claims and sites are: JADE SU	15 - 11211-21			
10.	C 12			
9.	TI TI			
8.	2			
7.	- 5			
6.				
5.	3C1 #03 333 70 30 30			
4. FREE GOLD A	BLM #05335 405535			
3. GUMMIT COLD	R/ M 4012 720 1127777			
2 POOL FUCK	BI M 405322			
CLAIM OR SITE NAME 1. MEGAN'S GOLD	BLM RECORDATION SERIAL NUMBER BLM 4250 23			
document with the BLM may result in a fine of up to \$250,000, a prison term not to exceed five years. 7. The mining claims, mill or tunnel sites for which this waiver from payment of the maintenance fees in the maintenance fees in the state of the state of the state of the maintenance fees in the state of th	s, or both. is requested are:			
intent to hold for these sites is required to be filed with the BLM by the December 30th following the 6. The undersigned understand and acknowledge that pursuant to 43 U.S.C. 1212 and 18 U.S.C. 1001, t				
the undersigned must file an affidavit of assessment work with the Bureau of Land Management (BLM) he December 30th following the filing of this waiver. The undersigned understand that if the assessment work obligation has not yet come due under 30 U.S.C. (for those claims in their first assessment year only), a notice of intent to hold reciting this condition must be recorded by the December 30th following the filing of this waiver. The undersigned understand that mill and tunnel sites may also be listed on this waiver and be waived from payment of the maintenance fee, and that a notice of				
The undersigned and all related parties owned ten or fewer mining claims, mill, or tunnel sites locate of America on September 1,	ed and maintained on Federal lands in the United States			

(City)

(State)

(Zip Code)

ATTN: BLM TOWHOMIT MAY CONCERN 3800 (9200) ML AMC 4053 25, AMC 405534 RE: MAINTENANCE FEE WAIVER HELD FOR REJECTION

WE SEND IN THIS ENVELOPE THE SIGNED DOCUMENT AS YOU REQUESTED.

PLEASE RELEASE THE COMPAN.

(FADE SUCCESS HOLDINGS INC

308A - 2041 ARROSMITH DR

OTTAWA, ON KIFTYT)

FROM THIS REFECTION.

THANKS!

REPRESENTATIVES OF

FADE SUCCESS HOLDINGS INC

Fails dibrahabour & Alle

JADE SUCCESS

HOLDINGS INC.

WYOMING, USA

PHOENIX, ARIZONA

437272 425083 TO WHOM IT MAY CONCERN, 405534 PLEASE MODIFY THE OFFICIAL 2 MAILING ADDRESS FOR (-EDITH SILVERHARBOUR) MEGAN SILVERHARBOUR) - FADE SUCCESS HOLDINGS INC - SUMMIT EXPONENTIAL LLC 2041 ARROWSMITH DR, UNIT308A OTTHWA, ON KIFTVT CANADA THANK 400!

74

AD 9/26/18

BLM AZ STATE OFFICE
2010 AUG 30 A 11: 19
PHOENIX. ARIZONA



Form 3830-4 (January 2017)

UNITED STATES DEPARTM OF THE INTERIOR BUREAU OF LAND MANAGEMENT

FORM APPROVED OMB NO.: 1004-0114 Expires: January 31, 2020

AFFIDAVIT OF ANNUAL ASSESSMENT WORK

NAME: Edith Silverharbour ADDRESS: 2041 Arrowsmith Dr, Unit 308A							
					*		
CITY, STATE, Z	IP: Ottawa, ON, K1J7V7, Canad	da (move	ed!!))		FOR CO	UNTY RECORDER'S	S USE
						No. of Claims 4	
						x \$10/claim	
	M IT MAY CONCERN:					Total due BLM \$ 40	
La Paz	, in the State	g conng	ขนดนร นทเ	patente	ed mining	ork for the assessment claim(s), located in the control of the claim(s).	nt year ending the County o
BLM Serial No.	, for the followin	of Arizor	Rg	Sec	ed mining Mer	County Recordation	Co. Recordin
de la compa	in the State	of Arizor	guous unj	Sec	ed mining Mer	claim(s), located in	the County o
BLM Serial No.	, in the State Name of Claim	of Arizor Tp Exa	Rg	Sec 5E 14	Mer MDM	County Recordation	Co. Recordin
BLM Serial No. 425083	Name of Claim Megan's Gold (20)	of Arizor Tp Exa	Rg mple: 13N	Sec 1 5E 14 11	Mer MDM Gila &SLRB	County Recordation	Co. Recordin
BLM Serial No. 425083 405327	Name of Claim Megan's Gold (20) Boot Jack (20) Summit Gold (20)	of Arizor Tp Exa 5N 5N	Rg mple: 13N 12W 12W	Sec 1 5E 14 11 11	Mer MDM Gila &SLRB Gila &SLRB	County Recordation	Co. Recordin
BLM Serial No. 425083 405327 407272	Name of Claim Megan's Gold (20) Boot Jack (20)	of Arizor Tp Exa 5N 5N	Rg 12W 12W	Sec 1 5E 14 11	Mer MDM Gila &SLRB	County Recordation Book and Page No.	Co. Recordin
BLM Serial No. 425083 405327 407272 405335	Name of Claim Megan's Gold (20) Boot Jack (20) Summit Gold (20)	of Arizor Tp Exa 5N 5N	Rg mple: 13N 12W 12W	Sec 1 5E 14 11 11	Mer MDM Gila &SLRB Gila &SLRB	County Recordation Book and Page No.	Co. Recording Date
BLM Serial No. 425083 405327 407272 405335	Name of Claim Megan's Gold (20) Boot Jack (20) Summit Gold (20)	of Arizor Tp Exa 5N 5N	Rg mple: 13N 12W 12W	Sec 1 5E 14 11 11	Mer MDM Gila &SLRB Gila &SLRB	County Recordation Book and Page No.	Co. Recording
BLM Serial No. 425083 405327 407272 405335	Name of Claim Megan's Gold (20) Boot Jack (20) Summit Gold (20)	of Arizor Tp Exa 5N 5N	Rg mple: 13N 12W 12W	Sec 1 5E 14 11 11	Mer MDM Gila &SLRB Gila &SLRB	County Recordation Book and Page No.	Co. Recording Date

#435 4453

(Continued on page 2)

markings sufficient to appropriately designate the corner of the claim to which it pertains and the name of the claim(s).	
I hereby certify under penalty of perjury under the laws of the State of Arizona that the foregoing statements are true and correct:	
(Signature of person responsible for above statement) Date: Que 28, 7018.	
Title 18 U.S.C. 1001 and 43 U.S.C. 1212 make it a crime for any person knowingly and willfully to make to any department or agency of the United States any false, fictitious or fraudulent statements or representations as to any matter within its jurisdiction.	
Notary Block	
day of 714 day 7 20 18 and 18 USA	
BY: EDITH SILVERHARBOUR OWNER DIRECTOR	
(Signature of Affiant) Sworn before me in the City of Ottawa, Title: Title:	
In the Province of Unitario, this William No. 11 c	SA
My Commission Expires: does not expire 28th day of August 2018 by Earth Silverharbour	
1. This is an optional form that may be used to satisfy the requirements for the Bureau of Land Management (BLM) under the provisions of 43 U.S.C. §1744 and 30 U.S.C. §28-28d and the regulations thereunder (43 CFR part 3835). Since local and State laws may vary, you should contact your local and State agencies where the claims are located to ensure all applicable laws and requirements are satisfied. 2. The claimant(s) must fill in the date in paragraph 1 for the applicable assessment year and the county and state where the claims are located. 3. All claim names, BLM serial numbers, legal descriptions, and original county recording information must be listed for the claims pertaining to this assessment notice. 4. The claimant(s) must complete paragraph 2 listing all labor or improvements which was performed on or did benefit the subject mining claims. The value and date of the labor or improvements must also be listed. The total amount of labor or improvements can be listed, but the total expenditure must equal at \$\frac{1}{2}\text{ast}\$ \frac{1}{2}\text{cond}\$	

www.purolator.com 1 888 SHIP-123





FROM/DE

Edith Silverharbour 2041 ARROWSMITH DR SUITE 308A GLOUCESTER, ON K1J 7V7 Canada 343-777-0141 REF: 100847MHUC4130558

of Land Management
US Department of the Interior
One North Central Ave Suite 800
PHOENIX, AZ, 850044427 United States

602-417-9413

EDITH SILVERHARBOUR SECURESHIP INC .100847 13497770141 1500 BANK. STREET. ST STE. 99-614 CLOUCESTER ON KIJ 7V7 CANADA SHIP OF LANI US DEPAI

OF LAND MANAGEMENT US DEPARTMENT OF THE INTERIOR 16024179413 ONE NORTH CENTRAL AVE SUITE 800 PHOENIX AZ 85004-4427 UNITED STATES

D





LTR 1 OF 1 SHP#: 662F 514T 33Z DATE: 29 AUG 2018

UPS EXPRESS









EDI-DOC

PHOENIX, ARIZONA

P1 :11 A OE 3UA 8105

BLM AZ STATE OFFICE

NE PAS COUVRIR



- Purolator

ATTACH BILL OF LADING OR SHIPPING LABEL HERE.

APPOSER LE CONNAISSEMENT OU L'ÉTIQUETTE D'EXPÉDITION ICI.



85% post consumer recycled content. 85% de cet emballage est fait de produits recyclés post-consommation.



RECYCLED RECYCLÉ
Paper made from recycled material
Papier fait à partir de matériaux recyclé:
FSC° C002262

Complete the Bill of Lading.
This envelope can be used for any Purolator Express delivery option.
For dutiable shipments to the United States or international destinations, customs documentation is required. The United States or international destinations, customs documentation is required.
• For details, conditions File 800 THE AVE 10 - 10 Purolator's Terms and Conditions on
Print and attach B PAROMA. on to this envelope.
Print and attach P PROWN S. OF ANGE Cette enveloper Express. Pour les envois passibles de une veuillez joindre les documents de douant.
 Pour obtenir de plus amples détails de même que les
Imprimer et apposer le connaissement ainsi que les autres documents sur cette enveloppe.

DO NOT COVER



NE PAS COUVRIR

Envelope is intended to carry content up to 450 g (1 lb) and if exceeded could cause damage to the shipment during processing.

Cette enveloppe sert à transporter jusqu'à 450 g (1 lb), tout contenu de poids supérieur pourrait causer des dommages à l'envoi durant son traitement.

www.purolator.com

1 888 SHIP-123

EDITH SILVERHAREOUR 2041 ARROWS MITH RD, UNIT 308A, OTTAWA, ON KI 37V7 CANADA

BLM AT STATE FRICE

2018 AUG 30 A II: 19
PHOENIX, ARIZONA.

-IIPurolator Purolator Express Envelope U.S. 10:30AM

FROM / DE

Edith Silverharbour 2041 ARROWSMITH DR SUITE 308A GLOUCESTER, ON K1J 7V7 Canada

343-777-0141 REF: 100847 MHUC4130558

TO/A

of Land Management
US Department of the Interior
One North Central Ave Suite 800
PHOENIX, AZ, 850044427
United States

602-417-9413



PUROLATOR PIN: 6920134690

DOCS

DESC: DOCUMENTS
VALUE: \$ 2.00 CAD
COUNTRY OF MFG: Canada

DATE: 28 AUG 2018

PIECES: 1 of/de 1 WEIGHT/POIDS: 1 LB

DUTIES/TAX

DDU:[X] DDP:[]

DESTINATION

OR

SOW



EWS - PD

Purolator's published terms and conditions apply. Warsaw Convention, 1929, as amended or supplemented (including liability limits therein), may also apply if shipment crosses international border(s). Les modalités et conditions publiées par Purolator s'appliquent. La Convention de Varsovie de 1929, dans sa version modifiée ou étoffée (y compris les limites de responsabilité qui y sont prévues), peut également s'appliquer si l'envoi franchit une ou plusieurs frontières.

United States Department of the Interior Bureau of Land Management

Receipt

DIV OF LANDS, MINRLS & ENERGY ONE N CENTRAL AVE PHOENIX, AZ 85004 -4427

No:

4254453

PHOENIX, AZ 85004 -442 Phone: 602-417-9200

Transaction #: 4369990

Date of Transaction: 09/04/2018

CUSTOMER:

JADE SUCCESS HOLDINGS INC 2041 ARROWSMITH DR UNIT 308A

OTTAWA,ON K1J 7V7 CA

LINE #	QTY	DESCRIPTION	REMARKS	UNIT PRICE	TOTAL
1	1.00	LOCATABLE MINERALS / MINING CLAIMS- NOT NEW-UNADJUD,ONE AUTH NO. ONLY / MINING CLAIM MONEY RECEIVED CASES: AMC425083/\$40.00	POL 2018/4 WAV	- n/a -	40.00
			TOT	AL:	\$40.00

	PAYMENT INFORMATION							
1	AMOUNT:	40.00	POSTMARKED:	N/A				
	TYPE:	CHECK	RECEIVED:	09/04/2018				
	CHECK NO:	1067						
	NAME:	JADE SUCCESS HOLDINGS INC						
		412 N MAIN ST STE 100						
		BUFFALO WY 82834 CA						

DELCARAGO	
 REMARKS	

This receipt was generated by the automated BLM Collections and Billing System and is a paper representation of a portion of the official electronic record contained therein.

Form 3830-2 (January 2017)

UNITED STATES DEPARTMENT OF THE INTERIOR BUREAU OF LAND MANAGEMENT



Amc 405325 405534 425083

FORM APPROVED OMB NO. 1004-0114
Expires: January 31, 2020

BLM RECORDATION SERIAL NUMBER

MAINTENANCE FEE WAIVER CERTIFICATION

SEE INSTRUCTIONS ON PAGE 2

1. This small miner waiver is filed for the assessment year beginning on September 1, 2017 and ending on September 1, 2018

2. The undersigned and all related parties owned ten or fewer mining claims, mill, or tunnel sites located and maintained on Federal lands in the United States of America on September 1, 2017.

3. The undersigned have performed the assessment work required by law for each mining claim listed prior to filing this waiver and understand that by filing this form, the undersigned must file an affidavit of assessment work with the Bureau of Land Management (BLM) by the December 30th following the filing of this waiver.

4. The undersigned understand that if the assessment work obligation has not yet come due under 30 U.S.C. 28 (for those claims in their first assessment year only), a notice of intent to hold reciting this condition must be recorded by the December 30th following the filing of this waiver.

5. The undersigned understand that mill and tunnel sites may also be listed on this waiver and be waived from payment of the maintenance fee, and that a notice of intent to hold for these sites is required to be filed with the BLM by the December 30th following the filing of this waiver.

6. The undersigned understand and acknowledge that pursuant to 43 U.S.C. 1212 and 18 U.S.C. 1001, the filling or recording of a false, fictitious, or fraudulent document with the BLM may result in a fine of up to \$250,000, a prison term not to exceed five years, or both.

7. The mining claims, mill or tunnel sites for which this waiver from payment of the maintenance fees is requested are:

CLAIM OR SITE NAME

Megan's Gold	AMC 425083				
2. Boot Jack	AMC 405327				
3. Summit Gold	AMC 437272	AMC 437272			
4. Free Gold A	AMC 405535				
5.					
6.		9.7			
7.					
8.					
9.					
10.					
The owner(s) (claimants) of the above mining claims and sites are: Jade Success Holdings Inc/s by Megan Silverharbour	Lide Success Holdings	Jean Silverhorbar			
(Owner's Name - Please Print)	(Owne	er's Signature)			
3806A Bloor Str W, Apt 1	Toronto, ON Canada	CA M9B6C2			
(Owner's Mailing Address)	(City)	(State) (Zip Code)			
Summit Exponential LLC/s by Edith Silverharbour	Ediki Silver	howbow Es.			
(Owner's Name - Please Print)	(Owne	er's Signature)			
3806A Bloor Str W, Apt 1	Toronto, ON Canada	CA M9B6C2			
(Owner's Mailing Address)	(City)	(State) (Zip Code)			
		er's Sionalure)			
(Owner's Name - Please Print)	(Owne	er's Signature)			
(Owner's Mailing Address)	(City)	(State) (Zin Code)			
	-				
(Owner's Name - Please Print)	(Owne	er's Signature)			
(Owner's Mailing Address)	(City)	(State) (Zip Code)			

STATEMENT

Edith Silverharbour (born on May 2, 1961, Hungary; residential address: 3806A Bloor Str W, Apt 1, Toronto, ON, M9B 6C2, Canada)

CEO, director, 50% owner of Almaglobe Group Inc and its successors and also CEO, director of Jade Success Holdings Inc (USA) and its successors and all their owned entities, rights and properties.

I, Edith Silverharbour make a statement that the ownership of all of these entities mentioned above are also under the 50% ownership of Megan Agnes Silverharbour (born on November 14, 1982, Hungary; residential address: 3806A Bloor Str W, Apt 1, Toronto, ON, M9B 6C2, Canada).

Megan Agnes Silverharbour is not a director, but owner and corporate secretary of them.

After my death the full ownership passes unto her without any question or special legal procedures, except what the relevant law provides with.

This should be also considered my final will.

In case of dispute, the law of Canada has the Jurisdiction to settle the argument.

Edik Silverbarbon

In front of Notary Public

August 16/16

PUB ONTAR

PHOENIX, ARIZONA

ATTN: BLM

To whom it may concern,

Reference number: 3800 (9200) RM

AMC425083, AMC437272

HI dear ReAnn Myers,

Here we attach the corrected Maintenance Fee Waiver Certification Form.

Signatories:

- For Jade Success Holdings Inc 3806A Bloor Str W, Apt 1, Toronto, ON Canada M9B6C2
 In this case was signed by Megan Silverharbour, who is the co-owner of ALMAGLOBE GROUP INC
 (Canadian Inc), which owns Jade Success Holdings Inc.
 Jade Success Holding Inc also owns other entities.
- For Summit Exponential LLC 3806A Bloor Str W, Apt 1, Toronto, ON Canada M9B6C2
 In this case was signed by Edith Silverharbour, who is the co-owner of ALMAGLOBE GROUP INC
 (Canadian Inc), which owns Jade Success Holdings Inc, which is the owner of Summit Exponential
 LLC.

Summarizing the entity structure again:

ALMAGLOBE GROUP INC (Canadian INC)

Owners/ signatories: Edith Silverharbour and Megan Silverharbour

Vowns

Jade Success Holdings Inc (USA Inc)

owns

Summit Exponential LLC (USA LLC)

Please also see the copy of Statement attached.

Thanks for your help.

Best regards: Edith Silverharbour and Megan Silverharbour

November 26, 2017.

Edille filverharbour

A A Dull to onen Privar nour cunris

Extremely Urgent

How the I raise the I enal Cita Damakla Fadrus range twenty-lour 8½'x 14" pages). If it exceeds the gross weight limit, a higher rate will apply. 227 grams or 0.5 lb. — including the FedEx Envelope, air waybill and contents (up to approximately

What is the weight limit for the FedEx® Envelope rate?

Reusable Envelope

BILL THIRD PARTY

TORYANN MYERS BUREAU OF LAND MANAGEMENT AZ OFFICE ONE NORTH CENTRAL AVE SUITE 800

PHOENIX AZ 85004 (602) 417-9413

MISSISSAUGA, ON L5P1C4 CANADA CA

(US)



FedEx.

10:30A INTL PRIORITY

NH ZSYA

7886 3881 9898

85004 PHX



tru 'neugrauntu si

nal el nosmañaña STATE CEPTOL

une valeur supérie rreison erronée ou r ur des États-Unis, tre de transport aér nu de catto anyeion a, la responsabilità ou de livraison non

Ex^{MD} pour le détail.

à 100 \$CAN. La valeur

ultez le Guide des services

pertes, de dommages, de

de responsabil

dEX?

our les envois he les dier d'espèces, de qu les douanes, cu les astriction s'applique a au Canada et dont la ntaire afin d'assurer o

pper williand X, ARIZCELA neak, la lesponseb te en reloppe est 50

> le détail. iide des services de FedEx iée est limitée à 100 \$US, à edEx à l'égard de pertes, de

plément. La valeur déclarée

in de Varsovie. Consultez le SCAN et peut être limitée internationale de FedEx^{MD} a trait aux dommages, Enveloppe re

environ 24 pages 8 14 x 14). Si le poids excède la li 227 grammes ou 0,5 lb — y compris l'enveloppe Fe Quel est le poids limite du tarif Env

lité en coqui a trait a r i'Enveloppe Fed inadéquat.

ur l'envoi précé

uels causés par

D 9898 11.29

er dans une En

our des documents. 1


AN ne doit pas être expédié age est interdit. s articles prohibés. Cet Etats-Unis dont la valeur es conditions de manutention itionaux dont la valeur excède ipatible avec le contenant et

815 aple able forma 50.30

ctez votre bureau FedEx

local si yous êtes situé hors du Canada. Visitez fadex.ca ou composez le 1.800.6oFed5.

Pull to onen / Turer nome murge >>>



TO REUSE: Cover or mark through any previous shipping information. RÉUTILISATION : Masquez ou biffez toute information sur les expéditions précédentes.

> Align top of FedEx Express Shipping Label here. Placez le côté supérieur de l'étiquette d'expédition FedEx Express ici.



For FedEx Express* Shipments Only Pour les envois FedEx Express* seulement

Align bottom of **Air Waybill Pouch** here. Placez le côté inférieur de l**a pochette de lettre de transport aérien** ici. Form 3830-2 (January 2017)

UNITED STATES DEPARTMENT OF THE INTERIOR BUREAU OF LAND MANAGEMENT

D. D.

AMC405325 405534 425083

FORM APPROVED 437272 OMB NO. 1004-0114

Expires: January 31, 2020

MAINTENANCE FEE WAIVER CERTIFICATION

SEE INSTRUCTIONS ON PAGE 2

1. This small miner waiver is filed for the assessment year beginning on September 1, 20/7 and ending on September 1,

2. The undersigned and all related parties owned ten or fewer mining claims, mill, or tunnel sites located and maintained on Federal lands in the United States of America on September 1, 2017.

3. The undersigned have performed the assessment work required by law for each mining claim listed prior to filing this waiver and understand that by filing this form, the undersigned must file an affidavit of assessment work with the Bureau of Land Management (BLM) by the December 30th following the filing of this waiver.

4. The undersigned understand that if the assessment work obligation has not yet come due under 30 U.S.C. 28 (for those claims in their first assessment year only), a notice of intent to hold reciting this condition must be recorded by the December 30th following the filing of this waiver.

5. The undersigned understand that mill and tunnel sites may also be listed on this waiver and be waived from payment of the maintenance fee, and that a notice of intent to hold for these sites is required to be filed with the BLM by the December 30th following the filing of this waiver.

 The undersigned understand and acknowledge that pursuant to 43 U.S.C. 1212 and 18 U.S.C. 1001, the filing or recording of a false, fictitious, or fraudulent document with the BLM may result in a fine of up to \$250,000, a prison term not to exceed five years, or both.

7. The mining claims, mill or tunnel sites for which this waiver from payment of the maintenance fees is requested are:

	CLAIM OR SITE NAME		BLM RECO	RDATION SEF	RIAL NUMBER	
Megan's Gold	t		BLM 425083	Amc	425083	5
2. Boot Jack		9 P.	BLM 405327	AMC	40532	
3. Summit Gold			BLM 407272	AMC	437272	Su
4. Free Gold A			BLM 405335		405535	
5.				~ ~	(II)	
6.					- See	
7.					-120	
8.				><		
9.		5				
10.				N	i CEJ	
The owner(s) (claim	ants) of the above mining claims and sites are:				5	
Jade Success I	Holdings Inc	A	Mus			
	(Owner's Name - Please Print)		(Owner's	Signature)		
3806A Bloor St	r W, Apt 1	Toronto, ON	Canada		M9B6C2	
	(Owner's Mailing Address)		(City)	(State)	(Zip Code)	_
Summit Expone		Sen	2/			
	(Owner's Name - Please Print)		(Owner's	Signature)		
3806A Bloor St	r W, Apt 1	Toronto, ON	Canada		M9B6C2	
	(Owner's Mailing Address)		(City)	(State)	(Zip Code)	
	(Owner's Name - Please Print)	-	(Owner's	Signature)		
	(Owner's Mailing Address)		(City)	(State)	(Zip Code)	
	12482	<u> </u>				
	(Owner's Name - Please Print)	TEREN	(Owner's	Signature)		
	(Owner's Mailing Address)	SEP 05 2017 1	(City)	(State)	(Zip Code)	-

Form 3830-4 (January 2017)

DSTATES DEPARTMENT OF THE INTERIOR BUREAU OF LAND MANAGEMENT

AFFIDAVIT OF ANNUAL ASSESSMENT WORK

FORM APPROVED OMB NO.: 1004-0114 Expires: January 31, 2020

Amc 405325

							405534
WHEN BECOD	DED MAIL DOCUMENT OF						425083
	DED, MAIL DOCUMENT T	O:					437272
NAME: Mega	n Silverharbour						
ADDRESS: 380	06A Bloor Str W, Apt 1						
CITY, STATE, ZI	P: Toronto, On M9B6C2 (Canada	a				
					FOR COL	JNTY RECORDER'S	USE
						No. of Claims 4	
						x \$10/claim	
						Total due BLM \$ \$40	0
TO ALL WHOM	IT MAY CONCERN:						
September 1	ts, or equivalent value adde , 2017 for the following , in the State	g contig	guous unp	Sec	d mining Mer	claim(s), located in to	the County of Co. Recording
BLM Serial No.	Name of Claim	-	mple: 13N		1	Book and Page No.	Date
425083	Megan's Gold (20)	5N	12W	11	Gila &SLRB		
405327	Boot Jack (20)	5N	12W	11	Gila &SLRB		
2 407272	Summit Gold (20)	5N	12W	11	Gila &SLRB		
5405335	Free Gold A (18)	5N	12W	11	Gila &SLRB	-	
		-					
	· · · · · · · · · · · · · · · · · · ·				1		
				·····			
						T	
(Continued on page 2)			PN		M. G. Frederick	. 0	
				AUG 2	2 2017	_	

2.	Type of labor and improvements (specify what was done and give the total value for that labor and
	improvement to show at least \$100 for each claim). If a geological, geochemical, or geophysical survey was
	performed, as per 30 U.S.C. 28-1, reference the title of the report of survey, give cost and date of the survey
	and report, and indicate it was filed with the County Recorder:

Description of Work Performed	Value of Work Performed	Date Work Was Performed
cleaning area from nature's and tourists' debris, maintain natural environment	>\$100/claim	May 19,20,21,22, 2017
surface works and imporvements		
	a v	

egan Silverharbour 3806 Bloor Str W, Apt 1, Toronto, ON M9B6C2, Canada						
346-2 Valhalla Inn Rd, Toronto, ON M9B6C3, Canada						
person who holds and claims the subject mining claim(s) for the value to indicate if there is a change of address:						
Current Mailing Address (please print)						
Megan Silverharbour, 3806A Bloor Str W, Toronto, ON M9B6C2 Canada						
Edith Silverharbour, 3806A Bloor Str W, Toronto, ON M9B6C2 Canada						
, in the second						
)						

(Form 3830-4, page 2)

(Continued on page 3)

٠,					
markir claim(ngs sufficient to appropriately s).	designate the corne	r of the claim to whic	h it pertains and th	e name of the
I here forego	by certify under penalty of ing statements are true and con	perjury under the lirect:	laws of the State of	Arizona	that the
	(Signature of person responsible	for above statement)	Date: <u>Ag //</u>	213	
Title agenc	18 U.S.C. 1001 and 43 U.S.C. 1212 by of the United States any false, ficti	make it a crime for any	person knowingly and wi	Ilfully to make to any	department or s jurisdiction.
		Notary			
SUBS	CRIBED AND SWORN TO before	me, this	_ day of Augus	st 20 17	<u> </u>
Ву:	M. hoppy	****			
Title:	(Signature of Affiant) THUY UYEV MI NGLOEN NOTARY PUBLIC FOR ONTARIO		THUY UYEN MI NGUYEN TORONTO NOTARY PUBLIC		
		/ PM 04 10 700	TORONTO, ONTARIO, MSR 3008		*
Му Со	mmission Expires: HOTAR	PUBLIC FOR HO, LAWYER	TEL: (416) 939-4158		
		1.3.0.6, # 659431			
		INSTRU	CTIONS		
1.	This is an optional form that ma under the provisions of 43 U.S.	y be used to satisfy th	e requirements for the B	ureau of Land Manag	gement (BLM)
	3835). Since local and State lay	/s may vary, you shou	ild contact your local and	State agencies wher	e the claims
2.	are located to ensure all applical The claimant(s) must fill in the	ole laws and requiremental for	ents are satisfied.	ent waar and the coun	tri and state
	where the claims are located.				
3.	All claim names, BLM serial nu	mbers, legal description	ons, and original county	recording informatio	n must be
4.	listed for the claims pertaining t The claimant(s) must complete	o this assessment notice aragraph 2 listing all	ce. labor or improvements v	vhich was performed	on or did
	benefit the subject mining claim	s. The value and date	of the labor or improver	ments must also be lis	sted. The total
5.	amount of labor or improvemen	s can be listed, but the	e total expenditure must	equal at least \$100 for	or each claim.
6.	The names and current mailing at The name and current mailing at	ddresses of the person	(claimant) of the claims	shall be listed in par	agraph 3. graph 4. The
	mailing address shall be the own	er's address and not t	he address of an agent or	anyone representing	the claimant.
7.	Be sure to note if there has been	a change of address.	:6-141-4-11		
′:	Paragraph 5 shall be completed erected, all notices were posted,	and that corners were	s verified that all monum	lents required by law	were properly
8.	An exact legible reproduction or	duplicate (other than	microfilm or other electronic	ronic media) of this a	ffidavit or
	another type of affidavit of asses	sment work that your	file or will file in the cou	nty where each claim	is located,
	must be filed with the BLM on of For mill or tunnel sites, a separa	e notice of intent to h	old must be filed with the	which the assessment	year ends.
	Requirements for filing a notice	of intent to hold can b	be found at 43 CFR 3835	.33.	
9.	A processing fee of \$10 for each of assessment work.	claim listed must be	remitted to the BLM alor	ng with this or any ot	her affidavit
	of assessment work.			. <u> </u>	
				7	
Continue	d on page 4)			0	
(Continue	d on page 4)	,		(Fo	orm 3830-4, page 3)

What is the weight limit for the FedEx® Envelope rate?

227 grams or 0.5 lb. — including the FedEx Envelope, air waybill and contents (up to approximately

uritaire afin d'asserer un trass

ix dont la valeur excède

Unis dont la valeur

es prohibés. Cet

ditions de manutention

doit pas être expédié

e avec le contenant et

MISSISSAUGA, ON L5P1C4 CANADA CA

227 gram

PHOENIX AZ 85004

TOOF LAND MANAGEMENT (BLM)
US DEPARTMENT OF THE INTERIOR BUREA ONE NORTH CENTRAL AVE SUITE 800

(US)



TRK# 7799 8310 5660

10:30A INTL PRIORITY

NH ZSYA

85004

を存在が

PHX











INTL PRIORITY (LP. 20028

60EX 1799 8310 5660

a a rull to obely tires nour oroger

Express

Reusable Envelope

RT 278

ine The loppe rau

 O_{100}^{999} . est le poids limite du tarif Envelog

ar l'Enveloppe Fedex" abilition on se qui a trait oux de ies ou 0,5 lb --- y compris l'envelupe à safx, l . Si le poids e, cèd. 3 limie d éter, marquez ou bilite, tout

lies dans une Envelop

pour las amois FadEx Expres

Te responsabilité de Fedto da, la responsabilité de Fedto se ou de livraison non affecte

enu de catte envelopre est 1 ettre de transport afrien inte eur des États-Mis, la respi ivraison errond a pur de livrai

à l'égard de pertes, de

le Guide des service

\$CAN. La valeur ur le détail. t limitée à 100 \$US, à

int. La valeur déclare

s services de FedEx

envelopine est 500 \$US. C

et peut ôtre limitée

t aux dommages,

Autres renseignements?

votre bureau FedEx Visitez fedex.ca ou composez le 1,800.GoFedEx 1,800.40 local si vous êtes situé hors du Canada.

00


enen/Tirer nour ouvrir 🏲 🕒 🟲

Hallman

frien et le contenu (soit

périeur sera appliqué,

sable format légal?



NIOSHIM ANGENTA

TO REUSE: Cover or mark through any previous shipping information RÉUTILISATION : Masquez ou biffez toute information sur les expéditions précédentes.

> Align top of FedEx Express Shipping Label here. Placez le côté supérieur de l'étiquette d'expédition FedEx Express ici.

For FedEx Express* Shipments Only Pour les envois FedEx Express* seulement

Align bottom of **Air Waybill Pouch** here. Placez le côté inférieur de la pochette de lettre de transport aérien ici.

United States Department of the Interior Bureau of Land Management

DIV OF LANDS, MINRLS & ENERGY ONE N CENTRAL AVE PHOENIX, AZ 85004 -4427

Phone: 602-417-9200

Receipt

No:

3942962

Transaction #: 4052638
Date of Transaction: 08/17/2017

CUSTOMER:

JADE SUCCESS HOLDINGS INC
3806A BLOOR ST W APT 1
TORONTO,ON M9B 6C2 CA

LINE #	QTY	DESCRIPTION	REMARKS	UNIT PRICE	TOTAL
1	1.00	LOCATABLE MINERALS / MINING CLAIMS- NOT NEW-UNADJUD,ONE AUTH NO. ONLY / MINING CLAIM MONEY RECEIVED CASES: AMC425083/\$40.00	2019	- n/a -	40.00
			TOTA	AL:	\$40.00

	PAYMENT INFORMATION							
1	AMOUNT:	40.00	POSTMARKED:	08/15/2017				
	TYPE:	CHECK	RECEIVED:	08/16/2017				
	CHECK NO:	1062						
	NAME:	JADE SUCCESS HOLDING IC	,					
	100	3806A BLOOR ST W APT 1						
		TORONTO ON M9B 6C2 CA						

REMARKS	

This receipt was generated by the automated BLM Collections and Billing System and is a paper representation of a portion of the official electronic record contained therein.

Form 3830-4 (January 2017)

UNITED STATES DEPARTMENT OF THE INTERIOR BUREAU OF LAND MANAGEMENT

AFFIDAVIT OF ANNUAL ASSESSMENT WORK

FORM APPROVED OMB NO.: 1004-0114 Expires: January 31, 2020

Amc 405325

	425083
WHEN RECORDED, MAIL DOCUMENT TO:	437272
NAME: Megan Silverharbour	
ADDRESS: 3806A Bloor Str W, Apt 1	
CITY, STATE, ZIP: Toronto, On M9B6C2 Canada	
	FOR COUNTY RECORDER'S USE
	No. of Claims 4
	x \$10/claim
	Total due BLM \$ \$40
TO ALL WHOM IT MAY CONCERN:	
1. The undersigned certifies that at least \$100 per comprovements, or equivalent value added, as the annual September 1, 2017 for the following contiguous under the Paz for the State of Arizona.	all assessment work for the assessment year ending

	BLM Serial No.	Name of Claim	Tp Exa	Rg mple: 13N	Sec 5E 14	Mer MDM	County Recordation Book and Page No.	Co. Recording Date
	425083	Megan's Gold (20)	5N	12W	11	Gila &SLRB		
	405327	Boot Jack (20)	5N	12W	11	Gila &SLRB		
4372	22 407272	Summit Gold (20)	5N	12W	11	Gila &SLRB		
40553	22 407272 35 405335	Free Gold A (18)	5N	12W	11	Gila &SLRB		
		,						
		,						/
				-			=	
							-	
								,

(Continued on page 2)

 \supset

2. Type of labor and improvements (specify what was done and give the total value for that labor and improvement to show at least \$100 for each claim). If a geological, geochemical, or geophysical survey was performed, as per 30 U.S.C. 28-1, reference the title of the report of survey, give cost and date of the survey and report, and indicate it was filed with the County Recorder:

Description of Work Performed	Value of Work Performed	Date Work Was Performed
cleaning area from nature's and tourists' debris, maintain natural environment	>\$100/claim	May 19,20,21,22, 2017
surface works and imporvements		

Name (please print)	Current Mailing Address (please print)
Megan Silverharbour	3806 Bloor Str W, Apt 1, Toronto, ON M9B6C2, Canada
Mohan Vellappillai	346-2 Valhalla Inn Rd, Toronto, ON M9B6C3, Canada
Name and mailing address of each painerals contained therein. Be sure	person who holds and claims the subject mining claim(s) for the vertex indicate if there is a charge of all the
Name (please print)	Current Mailing Address (please print)
Name (please print)	
Name (please print) Jade Success Holdings INC	Current Mailing Address (please print)
Name (please print) Jade Success Holdings INC	Current Mailing Address (please print) Megan Silverharbour, 3806A Bloor Str W, Toronto, ON M9B6C2 Canad
Name (please print) Jade Success Holdings INC	Current Mailing Address (please print) Megan Silverharbour, 3806A Bloor Str W, Toronto, ON M9B6C2 Canad
Name (please print) Jade Success Holdings INC	Current Mailing Address (please print) Megan Silverharbour, 3806A Bloor Str W, Toronto, ON M9B6C2 Canad
Name (please print) Jade Success Holdings INC	Current Mailing Address (please print) Megan Silverharbour, 3806A Bloor Str W, Toronto, ON M9B6C2 Canad
Name (please print) Jade Success Holdings INC Summit Exponential LLC	Current Mailing Address (please print) Megan Silverharbour, 3806A Bloor Str W, Toronto, ON M9B6C2 Canad

markings sufficient to appropriately designate the coclaim(s).	orner of the claim to which it pertains and the name of the
I hereby certify under penalty of perjury under the foregoing statements are true and correct:	ne laws of the State of Arizona that the
-Attron	Date: A o // >C
(Signature of person responsible for above statement	ent)
Title 18 U.S.C. 1001 and 43 U.S.C. 1212 make it a crime for agency of the United States any false, fictitious or fraudulent s	any person knowingly and willfully to make to any department or statements or representations as to any matter within its jurisdiction.
Nota	ary Block
SUBSCRIBED AND SWORN TO before me, this	day of August 20 17.
By: M. non	
(Signature of Affiant)	TUHY HYCH MI NOUVEN
Title: MOTARY PUBLIC FOR ONTARIO	THUY UYEN MI NGUYEN TORONTO NOTARY PUBLIC
	TORONTO, ONTARIO, MSR 3MB
My Commission Expires: NOTARY PUBLIC FOR PATARIO, LAWYER	TEL: (416) 939-4158
My Commission Expires: NTARIO, LAWYER DEXPRY: L.S.U.C. # 69443T	
INSTR	RUCTIONS
under the provisions of 43 U.S.C. §1744 and 30 U. 3835). Since local and State laws may vary, you sare located to ensure all applicable laws and requir 2. The claimant(s) must fill in the date in paragraph 1 where the claims are located. 3. All claim names, BLM serial numbers, legal descrilisted for the claims pertaining to this assessment in 4. The claimant(s) must complete paragraph 2 listing benefit the subject mining claims. The value and damount of labor or improvements can be listed, but 5. The names and current mailing addresses of the period. The name and current mailing address of each own mailing address shall be the owner's address and note and be sure to note if there has been a change of address. Paragraph 5 shall be completed to show the date it erected, all notices were posted, and that corners was another type of affidavit of assessment work that you must be filed with the BLM on or before December For mill or tunnel sites, a separate notice of intent to Requirements for filing a notice of intent to hold care.	iptions, and original county recording information must be notice. all labor or improvements which was performed on or did late of the labor or improvements must also be listed. The total at the total expenditure must equal at least \$100 for each claim. rson(s) performing the labor shall be listed in paragraph 3. Her (claimant) of the claims shall be listed in paragraph 4. The ot the address of an agent or anyone representing the claimant. It is a was verified that all monuments required by law were properly ere appropriately designated for all claims listed. In an microfilm or other electronic media) of this affidavit or out file or will file in the county where each claim is located, in 30 of the calendar year in which the assessment year ends.
(Continued on page 4)	(F- 2020 i



Reusable Envelope

227 grams or 0.5 lb, — including the FedEx Envelope, air waybill and contents (up to approximately What is the weight limit for the FedEx® Envelope rate?

00

nen / Tirer nour ouvrir 🏲 📂

89.5 C. . est le poids limite du tarif Envelop 227 grammes ou 0,51b -- y compris l'envelunes et Ex, 1.

er l'Enveloppe FedEx sabilitie en de qui a trait eux de 1). Si le poicis excèdit. la licelle d étal, macquez ou birtez cout

diesdans une Envelop pour cas documents, le c. te astruction s'applique aussi au pour los envois FadEx Expres curitaine afin diassiner un tr. c au Cauada et Jont la vaic

de responsabilité cle da, la responsabilité de Fedt. se cu de livraison non affectiv anuide catte enveloprie est 1 ettre de transport afrien int eur des Étets-U.is, la re-


TO OF LAND MANAGEMENT

OF LAND MANAGEMENT (BLM)
US DEPARTMENT OF THE INTERIOR BUREA ONE NORTH CENTRAL AVE SUITE 800

PHOENIX AZ 85004

(US)



















10:30A

TRK# 7799 8310 5660 INTL PRIORITY

NH ZSYA

85004 _{AZ-US} PHX

AYZ

NOTE PRIORITY (LR 20028

HX

FecEx 1799 8310 5660

a first state of the state of t

< < ruli in quell i liter nour nager

= Fnveloppe réul

ien et le contenu (soit śrieur sera appliqué. voi précédent. FedEx ormat légal?

ditions de manutention avec le contenant et loit pas être expédié

dont la valeur excède Jnis dont la valeur

de dommages, de le Guide des service SCAN. La valeur ur le détail.

l'égard de pertes, de limitée à 100 \$US, à nt. La valeur déclaré services de FedEx

z une valuur aupérieure et ac

ivraison er oné a bu de livra

tto envelopine est 500 \$US.

responsabilité ne route ou par air es.

sovie. Consultez le male de FedEx^M et peut être limitée t aux dommages,

Visitez fedex.ca ou composez le 1.800.GoFedEx 1.800. local si vous êtes situé hors du Canada.

Autres renseignements?

otre bureau FedEx

United States Department of the Interior Bureau of Land Management

Receipt

DIV OF LANDS, MINRLS & ENERGY ONE N CENTRAL AVE PHOENIX, AZ 85004 -4427 Phone: 602-417-9200

No:

3942962

Transaction #: 4052638 Date of Transaction: 08/17/2017

CUSTOMER:

JADE SUCCESS HOLDINGS INC 3806A BLOOR ST W APT 1 TORONTO,ON M9B 6C2 CA

LINE #	QTY	DESCRIPTION	REMARKS	UNIT PRICE	TOTAL
. 1	1.00	LOCATABLE MINERALS / MINING CLAIMS- NOT NEW-UNADJUD,ONE AUTH NO. ONLY / MINING CLAIM MONEY RECEIVED CASES: AMC425083/\$40.00	2018	- n/a -	40.00
			TOTA	AL:	\$40.00

PAYMENT INFORMATION				
1	AMOUNT:	40.00	POSTMARKED:	08/15/2017
	TYPE:	CHECK	RECEIVED:	08/16/2017
	CHECK NO:	1062		-
	NAME:	JADE SUCCESS HOLDING IC 3806A BLOOR ST W APT 1 TORONTO ON M9B 6C2 CA	,	

REMARKS	
	, , , , , , , , , , , , , , , , , , , ,

This receipt was generated by the automated BLM Collections and Billing System and is a paper representation of a portion of the official electronic record contained therein.

Authorized Date 06/12/2017
Instructions to Accounts AZA BLM REFUND \$10, TO ALMAGLOBE GROUP INC, FOR OVERPAYMENT OF FEES, ON AMC425083, RECEIPT #3635159. RM
Login ID 6222
Entry Date 06/12/2017

Total Amount \$10.00

Amc405325 405534 415224 425083 437272

ATTN: Department of the Interior
Bureau of Land Management
Arizona State Office
One North Central Ave, Suite 800
Phoenix, Arizona 85004-4427

ATTN: Ebert, Rodney

Dear Ebert, Rodney

Regarding the letter that arrived on Oct 8, 2016, we send to you the following documents:

1./2./Maintenance Fee waivers for all the mining claims World Industries Inc, Jade Success Holdings Inc (successor of Almaglobe Group Inc—name change already paid for all the mines in March, 2016 and in August 2016), SASH Management Holdings LLC and Summit Exponential LLC has.

We prepared these Maintenance Fee Waivers with special attention related to the mines were mentioned in BLM's letter: AMC 405535, AMC 405536 and AMC 415227.


As we learnt from Ebert, Rodney's email:

- --AMC 405536 and AMC 405535 is registered under World Industries Inc and Jade Success Holdings;
- --AMC 415227 is registered under Jade Success Holdings* (successor of Almaglobe Group Inc) and SASH Management Holdings LLC.

2./ We also would like to mention that the official address for

-Jade Success Holdings INC			
-Summit Exponentail LLC			£ 7
-SASH Management Holdings LLC is still		2016	
3806A Bloor Str W, Apt 1, Toronto, ON M9B6C2 Canada	FX	330	. > N.20
In case of letter sent by courier, please send it here.	$\overline{\mathbf{x}}$	1.	. S.C.
Optionally we have a mailing address now too:	23		EV
2967 Dundas St W, Unit #100, Toronto, ON M6P1Z2 Canada	7	U	OB.
	$\stackrel{\bigcirc}{=}$	is	
	 ~	5	(5)





4./ We also file two deeds in one notarized document.

5./Since this year any deeds we sent, we did NOT receive any stamped copy back, we would like to ask for them to be sent, if it is possible.

5./ By going through the LR2000 database we found that even though we paid for the name change of AMC 415227, it is still registered under Almaglobe Group Inc name. Can you please be so kind to correct it. We attached the copy of checks.

Thanks: Edik Schollow Gry Edith Silverharbour

JABE SUG

Officer of

-Jade Success Holdings INC

-Summit Exponentail LLC

-SASH Management Holdings LLC

647-925-1499

Almaglobe1@gmail.com

WYOMING. USA

SASH MANAGEMENT HOLDING LLC.

EXPONENTIAL LLG. WYOMINT, USA

Acholly I already paid once for this is recordation of AMC 405536, but here we are for recordation again since if was not recorded by ELM on March, 2016.
Thank you! Thank you! If

When recorded, please return to:

Edith Silverharbour C/O ((JADE SUCCESS HOLDINGS INC)) 2967 Dundas St W, Unit #100 Toronto, ON Canada M6P 1Z2

And

WORLD INDUSTRIES INC 848 N. Rainbow Blvd, #2398, Las Vegas, NV 89107.

QUIT CLAIM DEED and AGREEMENT

was prepared on November 17, 2016.

By WORLD INDUSTRIES INC, address: 848 N. Rainbow Blvd, #2398, Las Vegas, NV 89107 and

JADE SUCCESS HOLDINGS INC, address: Edith Silverharbour C/O 2967 Dundas St W, Unit #100, Toronto, ON Canada M6P1Z2.

CHANGE OF UNDIVIDED OWNERSHIP:

DEED 1:

Free Gold A, AMC 405535

Original ownership: 50% World Industries Inc, 50% Jade Success Holdings INC

From this day forward, for valuable consideration of \$1.00 (one dollar), that is hereby acknowledged Grantor (World Industries Inc) does hereby remise, release and quit claim deed its 50% claim unto Grantee—Jade Success Holdings INC-- all the rights, title, interest and claim regarding the Free Gold A, AMC 405535.

This way Jade Success Holdings INC is the exclusive owner of AMC 405535, 18 Acre lodge mining claim.

DEED 2:

Free Gold B, AMC 405536

Original ownership: 50% World Industries Inc, 50% Jade Success Holdings INC

From this day forward, for valuable consideration of \$1.00 (one dollar), that is hereby acknowledged Grantor (Jade Success Holdings Inc) does hereby remise, release and quit claim deed claim unto Grantee—World Industries INC-- all the rights, title, interest and claim regarding the Free Gold B, AMC 405536.

This way World Industries is the exclusive owner of MC 405536, 18 Acre lodge mining claim.

2016 DEC -7 P 2:55

Illustration A:

↑ 1 Mile all the way down			
	Section	on 11	**
	← 1320" →		
← 1320" →	These are the mining claims: Free Gold A,B (lodge) AMC 405335; AMC 405336;	← 1320" →	

PHOEMIX, ARIZONA

1 Mile ↔

Illustration B.

enhanced look of highlighted section from Illustration B after this deed:

Free Gold B 660\$ AMC 405536	←exclusive owner: World Industries Inc.
	←excusive
Free Gold A	owner: Jade
660‡	Success Holdings
AMC 405535	Inc
1320↔	

Free Gold A: Section 11, S ½, SE ¼, SW ¼, township 5N, Range 12 W La Paz county (south half of original (A and B as one mine))	AMC 405535
And Jade Success Holdings Inc became the exclusive owner of Free Gold A (18 Acre) AMC 405535	

. , , 3 ,

Free Gold B: Section 11, S ½, SE ¼, SW ¼, township 5N, Range 12 W La Paz county (north half of original (Free Gold A and B as one mine))

From this day World Industries, Inc., became the exclusive owner of Free Gold B (18 Acre) AMC 405536

AMC 405536

Exempt per ARS 11-1134 A6

In witness whereof, the said World Industries, Inc., by its representative signed this document on the day it is written above.

Representative of World Industries, Inc.,

Notary Public

JOHN L. MILLS

Notary Public, State of Florida

Commission# FF 70079

My comm. expires Nov. 12, 2017

SIGNING FIRE SUCCESS HOLDING INC

In witness whereof, the said EDITH SILVERHAREDOUK by its representative signed this document on the day it is written above.

BLM AZ STATE CETICE

SUID DEC -1 P 2: 5'
PHOENIX, ARIZONA

Elik Silverharbour

CEC 0 2 2016

Representative of Jade Success Holdings Inc

JEFFERY A. BROWN Toronto Notary Public 800 Bathurst Street, Suite 404 Toronto, Ontario, M5R 3M8

Tel: (416) 939-4158

Notary Public

DEC TO 2 2016

JADE SUCCESS HOLDIGS INC, successor of Almaglobe Group Inc (registered agent's address: Wyoming Registered Agent Services LLC, 412 N Main Str, STE 100 Buffalo, Wyoming, 82834 and correspondence address: Edith Silverharbour C/O ((JADE SUCCESS HOLDINGS INC)) 2967 Dundas St W, Unit #100 Toronto, ON Canada M6P 1Z2

When recorded, please return to:

Edith Silverharbour C/O ((JADE SUCCESS HOLDINGS INC)) 2967 Dundas St W, Unit #100 Toronto, ON Canada M6P 1Z2

And

WORLD INDUSTRIES INC 848 N. Rainbow Blvd, #2398, Las Vegas, NV 89107.

QUIT CLAIM DEED and AGREEMENT

was prepared on November 17, 2016.

By WORLD INDUSTRIES INC, address: 848 N. Rainbow Blvd, #2398, Las Vegas, NV 8 and

JADE SUCCESS HOLDINGS INC, address: Edith Silverharbour C/O 2967 Dundas St Winit #70 Toronto, ON Canada M6P1Z2.

HOEMIX. ASIZODINITA NA SEMESTRICE NA AZ SEMESTRICE NA AZ SEMESTRICE NA AZ SEMESTRICE

CHANGE OF UNDIVIDED OWNERSHIP:

DEED 1:

Free Gold A, AMC 405535

Original ownership: 50% World Industries Inc, 50% Jade Success Holdings INC

From this day forward, for valuable consideration of \$1.00 (one dollar), that is hereby acknowledged Grantor (World Industries Inc) does hereby remise, release and quit claim deed its 50% claim unto Grantee—Jade Success Holdings INC-- all the rights, title, interest and claim regarding the Free Gold A, AMC 405535.

This way Jade Success Holdings INC is the exclusive owner of AMC 405535, 18 Acre lodge mining claim.

DEED 2:

Free Gold B, AMC 405536

Original ownership: 50% World Industries Inc, 50% Jade Success Holdings INC

From this day forward, for valuable consideration of \$1.00 (one dollar), that is hereby acknowledged Grantor (Jade Success Holdings Inc) does hereby remise, release and quit claim deed claim unto Grantee—World Industries INC-- all the rights, title, interest and claim regarding the Free Gold B, AMC 405536.

This way World Industries is the exclusive owner of MC 405536, 18 Acre lodge mining claim.

1 Mile all the way down			
	Secti	on 11	
	← 1320" →		
↑	These are the mining claims:	1	
1320"	Free Gold A,B (lodge) AMC 405335, AMC 405336;	1320"	
+		↓	

PHOENIX, ARIZONA

15:5 - 1 15 5:21

Illustration B.

enhanced look of highlighted section from Illustration B after this deed:

	1
Free Gold B 660\$ AMC 405536	←exclusive owner: World Industries Inc.
Free Gold A 660↑ AMC 405535	←excusive owner: Jade Success Holdings Inc

Free Gold A: Section 11, S ½, SE ¼, SW ¼, township 5N, Range 12 W La Paz county (south half of original (A and B as one mine))	AMC 405535	
And Jade Success Holdings Inc became the exclusive owner of Free Gold A (18 Acre) AMC 405535		

Free Gold B: Section 11, S 1/2, SE 1/4,, SW 1/4, township 5N, Range 12 W La Paz county (north half of original (Free Gold A and B as one mine))

AMC 405536

From this day World Industries, Inc., became the exclusive owner of Free Gold B (18 Acre) AMC 405536

Exempt per ARS 11-1134 A6

In witness whereof, the said World Industries, Inc., by its representative signed this document on

the day it is written above.

Representative of World Industries, Inc.,

Notary Public

SIGNING FOR:

FADE SUCCESS HOLDINGS INC

In witness whereof, the said **EDITH** SIVERHALE OUR by its representative signed this document on the day it is written above.

Edik Silverlandrour DEC 022016

Representative of Jade Success Holdings Inc

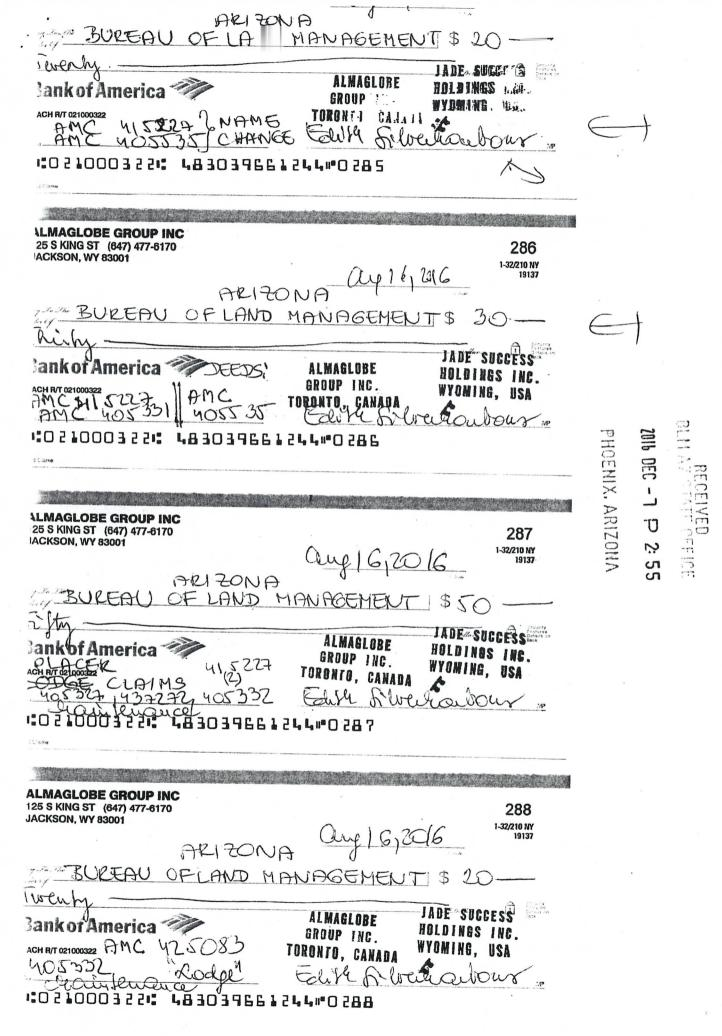
Notary Public

Tel: (416) 939-4158 CEC 0 2 2016

JEFFERY A. BROWN Toronto Notary Public 800 Bathurst Street, Suite 404

oronto, Ontario, M5R 3M8

JADE SUCCESS HOLDIGS INC, successor of Almaglobe Group Inc (registered agent's address: Wyoming Registered Agent Services LLC, 412 N Main Str, STE 100 Buffalo, Wyoming, 82834 and correspondence address: Edith Silverharbour C/O ((JADE SUCCESS HOLDINGS INC)) 2967 Dundas St W, Unit #100 Toronto, ON Canada M6P 1Z2



United States Department of the Interior Bureau of Land Management

Receipt

DIV OF LANDS, MINRLS & ENERGY ONE N CENTRAL AVE PHOENIX, AZ 85004 -4427 Phone: 602-417-9200

No:

3718196

Transaction #: 3823260
Date of Transaction: 12/08/2016

CUSTOMER:

ALMAGLOBE GROUP INC
3806A BLOOR ST W UNIT 1
TORONTO,ON M9B 6C2 CA

LINE #	QTY	DESCRIPTION	REMARKS	UNIT PRICE	TOTAL
1	1.00	LOCATABLE MINERALS / MINING CLAIMS-NOT NEW-UNADJUD,ONE AUTH NO. ONLY / MINING CLAIM MONEY RECEIVED CASES: AMC405536/\$20.00	QCD - 2 / MAINT FEE WAIVERS (6) 2017	- n/a -	20.00
	TOTAL: \$20.00				\$20.00

		PAYMENT INFORMATION		
1	AMOUNT:	20.00	POSTMARKED:	12/05/2016
	TYPE:	CHECK	RECEIVED:	12/07/2016
	CHECK NO:	289		
	NAME:	ALMAGLOBE GROUP INC 3806A BLOOR ST W UNIT 1 TORONTO ON M9B 6C2 CA		

	REMARKS	
,		

This receipt was generated by the automated BLM Collections and Billing System and is a paper representation of a portion of the official electronic record contained therein.

Form 3830-2 (October 2013)

UNITED STATES DEPARTMENT OF THE INTERIOR BUREAU OF LAND MANAGEMENT

FORM APPROVED OMB NO. 1004-0114

Expires: October 31, 2016

437272

MAINTENANCE FEE WAIVER CERTIFICATION

SEE INSTRUCTIONS ON PAGE 2

- and ending on September 1, 2017 This small miner waiver is filed for the assessment year beginning on September 1, 2016
- The undersigned and all related parties owned ten or fewer mining claims, mill, or tunnel sites located and maintained on Federal lands in the United States of America on September 1, 2016
- The undersigned have performed the assessment work required by law for each mining claim listed prior to filing this waiver and understand that by filing this form, the undersigned must file an affidavit of assessment work with the Bureau of Land Management (BLM) by the December 30th following the filing of this waiver.
- The undersigned understand that if the assessment work obligation has not yet come due under 30 U.S.C. 28 (for those claims in their first assessment year only), a notice of intent to hold reciting this condition must be recorded by the December 30th following the filing of this waiver.
- The undersigned understand that mill and tunnel sites may also be listed on this waiver and be waived from payment of the maintenance fee, and that a notice of intent to hold for these sites is required to be filed with the BLM by the December 30th following the filing of this waiver.
- The undersigned understand and acknowledge that pursuant to 43 U.S.C. 1212 and 18 U.S.C. 1001, the filing or recording of a false, fictitious, or fraudulent document with the BLM may result in a fine of up to \$250,000, a prison term not to exceed five years, or both.
- 7. The mining claims, mill or tunnel sites for which this waiver from payment of the maintenance fees is requested are:

CLAIM OR SITE NA	ME		BLM RECOR	DATION SERIA	AL NUMBER
1. Megan's Gold			AMC 425083		V
2. Boot Jack			AMC 405327		
3. Summit Gold			AMC 437272		
Free Gold (south)	-	,	AMC 405332/C4	0520)	405536
5. Free Gold A (south)			AMC 405535		564
6. Winding Wash (2 companies)			AMC 415227		
7.				,	
8.					
9.	Amade a second and		2		
10.					
The owner(s) (claimants) of the above mining claims and sites	are:				
Jade Success Holdings INC HOL	E SUCCESS DINGS INC.	Edile	L' Wellado	our S	ly
(Owner's Name - Please Print) Y 0	MING, USA		(Owner's	Signature)	
3806A Bloor Str W, Apt 1	-	Toronto, ON	I Canada	-	M9B6C2
(Owner's Mailing Address)	SUMMIT	21 12 2 - 2	(City)	(State)	(Zip Code)
Summit Evacacation I I C	PONENTIAL LLC Wyoming, USA		Filverlesa	bour S	Suy
(Owner's Name - Please Print)			(Owner's	Signature)	
3806A Bloor Str W, Apt 1	OFTE	Toronto, ON	Canada		M9B6C2
(Owner's Mailing Address)	ASH MANAGEME -HOLDING_LLG	N I	(City)	(State)	(Zip Code)
SASH Management Holdings LLC	WYOMING, US		Liberton	bour	Suy
(Owner's Name - Please Print)			(Owner's	Signature)	
3806A Bloor Str W, Apt 1		Toronto, ON			M9B6C2
(Owner's Mailing Address)			(City)	(State)	(Zip Code)
			W. XIM JUST	¥	
(Owner's Name - Please Print)		AHOT	City) 81 9Phoens	Signature)	
(Owner's Mailing Address)	JTERE		(City)	(State)	(Zip Code)
(Continued on page 2)	568 06 201	8 83	113- (13' SAD A	TTACHED DO	CAMCHISZZ

SEE ATTACHED WADNER FOR AMC: 405535, 405536 Andrido en en entre Anto Descours entre en entre

Form 3830-2 (October 2013)

COM

(Continued on page 2)

LED STATES DEPARTMENT OF THE INTERIOR BUREAU OF LAND MANAGEMENT

MAINTENANCE FEE WAIVER CERTIFICATION



FORM APPROVED OMB NO. 1004-0114 Expires: October 31, 2016

BLM RECORDATION SERIAL NUMBER

SEE INSTRUCTIONS ON PAGE 2

- This small miner waiver is filed for the assessment year beginning on September 1, 2016 and ending on September 1, 2017
- The undersigned and all related parties owned ten or fewer mining claims, mill, or tunnel sites located and maintained on Federal lands in the United States of America on September 1, 2016
- The undersigned have performed the assessment work required by law for each mining claim listed prior to filing this waiver and understand that by filing this form, the undersigned must file an affidavit of assessment work with the Bureau of Land Management (BLM) by the December 30th following the filing of this waiver.
- The undersigned understand that if the assessment work obligation has not yet come due under 30 U.S.C. 28 (for those claims in their first assessment year only), a notice of intent to hold reciting this condition must be recorded by the December 30th following the filing of this waiver.
- The undersigned understand that mill and tunnel sites may also be listed on this waiver and be waived from payment of the maintenance fee, and that a notice of intent to hold for these sites is required to be filed with the BLM by the December 30th following the filing of this waiver.
- The undersigned understand and acknowledge that pursuant to 43 U.S.C. 1212 and 18 U.S.C. 1001, the filling or recording of a false, fictitious, or fraudulent document with the BLM may result in a fine of up to \$250,000, a prison term not to exceed five years, or both.
- 7. The mining claims, mill or tunnel sites for which this waiver from payment of the maintenance fees is requested are:

CLAIM OR SITE NAME

1. Boot Jack	AMC 405327		
2. Megan's Gold	AMC 425083		
3. Summit Gold	AMC 437272		
4. Winding Wash (2 companies)	AMC 415227		<u>G9</u>
5.			ED .
6.		39 E	NX
7.		≥< 1.	
8.		A	Every Comment
9.		T T	90
10.		<u> </u>	— — — — — — — — — — — — — — — — — — —
Jade Success Holdings INC (succ. Almaglobe Group INC)	DE SUCCESSIVE Riverbabo	s Signature)	V
ຜາກ; 2967 Dundas St W, Unit #100,	DINGS INC. MING. TOTSATO,	ON	M6P1Z2
(OPTIONAL) (Owner's Mailing Address)	(City)	(State)	(Zip Code)
Summit Exponential LLC SUMMIT	Edik Silverlesul	our, office	e/
(Owner's Name - PKRONENT 1 1 1,	(Owner)	's Signature)	
2967 Dundas St W, Unit #100, WY 7 11	Toronto,	ON	M6P1Z2
(OPTIONAL) (Owner's Mailing Address)	(City)	(State)	(Zip Code)
SASH Management Holdings LLC (Owner's Name - Please Print) HOLDING LL	ENT Edike Silverlando	an office	V
2967 Dundas St W, Unit #100, WYOMING,	Toronto,	ON	M6P1Z2
OPTION Province 's Mailing Address)	(City)	(State)	(Zip Code)
OFFICIAL ADDRESS IS STILL:		O) APTI	COHPAN
(Owner's Name - Please Print) TOKONT	CANADA: C	s Signature)	
(Owner's Mailing Address)	(City)	(State)	(Zip Code)

Form 3830-2 (October 2013)

1. FREEGOLD B (18 ACRE)

U D STATES DEPARTM OF THE INTERIOR BUREAU OF LAND MANAGEMENT

MAINTENANCE FEE WAIVER CERTIFICATION



AMC 405536

FORM APPROVED OMB NO. 1004-0114 Expires: October 31, 2016


BLM RECORDATION SERIAL NUMBER

SEE INSTRUCTIONS ON PAGE 2

- 1. This small miner waiver is filed for the assessment year beginning on September 1, 2016 and ending on September 1, 2017
- 2. The undersigned and all related parties owned ten or fewer mining claims, mill, or tunnel sites located and maintained on Federal lands in the United States of America on September 1, 2016.
- 3. The undersigned have performed the assessment work required by law for each mining claim listed prior to filing this waiver and understand that by filing this form, the undersigned must file an affidavit of assessment work with the Bureau of Land Management (BLM) by the December 30th following the filing of this waiver.
- 4. The undersigned understand that if the assessment work obligation has not yet come due under 30 U.S.C. 28 (for those claims in their first assessment year only), a notice of intent to hold reciting this condition must be recorded by the December 30th following the filing of this waiver.
- 5. The undersigned understand that mill and tunnel sites may also be listed on this waiver and be waived from payment of the maintenance fee, and that a notice of intent to hold for these sites is required to be filed with the BLM by the December 30th following the filing of this waiver.
- 6. The undersigned understand and acknowledge that pursuant to 43 U.S.C. 1212 and 18 U.S.C. 1001, the filing or recording of a false, fictitious, or fraudulent document with the BLM may result in a fine of up to \$250,000, a prison term not to exceed five years, or both.
- 7. The mining claims, mill or tunnel sites for which this waiver from payment of the maintenance fees is requested are:

CLAIM OR SITE NAME

2. FREE GULD H (18 ACRE)	AMC	105535	
3.			
4.		(1)	in.
5.			7 R C
6.		A -	ूर्म
7.			黃
8.		0	7
9.		D OI	5
10.		eli-uso -	•
The owner(s) (claimants) of the above mining claims and sites are:			
World Industries, Inc.,		CiDemic	her
(Owner's Name - Please Print)	(0)	Owner's Signature)	
848 N. Rainbow Blvd., JADE SUCCESS	Las Vegas	NV	89017
(Owner's Mailing Address) HOLDINGS INC.	(City)	(State)	(Zip Code)
FADE SUCCESS HOLDINGS	Faith Silvalu	ebour	
(SUCCESSOR OF ALMAGLOBE GROUP	(1)(1)	Owner's Signature)	
2967 DUNDAS ST WI UNITION	TORONIO	ON	M6P1Z2
ALREADY PAID FOR WAME CHAN	JGE ON (City)	a 2016 (State)	(Zip Code)
BUT IT WAS NOT RECORDED	BY BLM.		
(Owner's Name - Places Print))wnar's Signatura)	
	ITH SILVERHA	LEBOUR 4	0
(Owner's Mailing Address)	(City)	(State)	(Zip Code)
(Owner's Mailing Address) 7806 A BLOCK STR W, THS TORONTO, ON M9B6	APTI		
TORONTO, ON M9BE	SCL CHIVITAI	7	
OLLES FOND (W@wner's Name - Please Print) ODP LESS.	(0	Owner's Signature)	
OPTIONAL (Owner's Mailing Address)	(City)	(State)	(Zip Code)
(Continued on page 2)			
ORRECTS ORIGINAL			
ADVER FOR AMC 405536, 405535			



earth smart
FedEx carbon-neutral
envelope shipping
Expédition d'enveloppe
FedEx carboneutre

Align top of FedEx Express® shipping label here.

Placez le côté supérieur de l'étiquette d'expédition
FedEx Express™ ici.

Envelope Enveloppe

ZHI DEC - T P 2:5





TO OF LAND MANAGEMENT- EBERT RODNEY US DEPARTMENT OF THE INTERIOR BUREA ONE NORTH CENTRAL AVE SUITE 800

PHOENIX AZ 85004 (602) 417-9200 REF 100847kL5A3251326

(US)



Fedex.

TRK# 7848 5966 2331

10:30A INTL PRIORITY

NH ZSYA

85004 AZ-US PHX



FedEx O430 7848 5966 2331

OA with the contain 85004 AZ-US PHX





Wyoming Secretary of State
State Capitol Building, Room 110
200 West 24th Street
Cheyenne, WY 82002-0020 Ph. 307.777.7311 Fax 307.777.5339 Email: Business@wyo.gov



Ed Murray, WY Secretary of State FILED: 12/21/2015 08:19 AM Original ID: 2012-000614621 Amendment ID: 2015-001835895

Profit Corporation Articles of Dissolution by Incorporators or Initial Directors

1. Corporation name:	
ALMAGLOBE GROUP INC.	
2. Date of incorporation: 01/13/2012 (Date - mm/dd/yyyy)	
3. Check one box only.	
None of the shares have been issued.	
OR	
The incorporation has not commenced by	
4. No debt of the corporation remains unpaid.	06
5. The net assets of the corporation remaining affi were issued.	ter winding up have been distributed to the shareholders, if shares
6. Check one box only.	Received
A majority of the incorporators authorize	
OR	
A majority of the initial directors author	20
Signature: Edik Silvelionbour	Date: 12/01/2015 (mm/dd/yyyy)
Print Name: Edith Silverharbour	Contact Person: Edith Silverharbour
Title: incorporator, director	Daytime Phone Number: 647-925-1499
	Email: esilverharbour@gmail.com
	(Email provided will receive filing evidence) *May list multiple email addresses
The Articles of Dissolution may be executed Please submit one originally signed docum	o the Secretary of State to ensure all areas have been sing of your documents.
	AFR 12 2018

STATE OF WYOMING Office of the Secretary of State

I, ED MURRAY, Secretary of State of the State of Wyoming, do hereby certify that the filing requirements for the issuance of this certificate have been fulfilled.

CERTIFICATE OF DISSOLUTION

ALMAGLOBE Group Inc.

I have affixed hereto the Great Seal of the State of Wyoming and duly executed this official certificate at Cheyenne, Wyoming on this 21st day of December, 2015



Filed Date: 12/21/2015

Secretary of Spate

By: Chris Hoshaw

STATE OF WYOMING Office of the Secretary of State

I, ED MURRAY, SECRETARY OF STATE of the STATE OF WYOMING, do hereby certify that the filing requirements for the issuance of this certificate have been fulfilled.

CERTIFICATE OF INCORPORATION

Jade Success Holdings Inc

Accordingly, the undersigned, by virtue of the authority vested in me by the law, hereby issues this Certificate.

I have affixed hereto the Great Seal of the State of Wyoming and duly executed this official certificate at Cheyenne, Wyoming on this 21st day of December, 2015.



Filed Date: 12/21/2015

Secretary of State

y: Chris Hoshaw



Wyoming Secretary of State

State Capitol Building, Room 110 200 West 24th Street Cheyenne, WY 82002-0020 Ph. 307.777.7311 Fax 307.777.5339

Email: Business@wyo.gov

Ed Murray, WY Secretary of State FILED: 12/21/2015 08:38 AM

ID: 2015-000702206

Profit Corporation Articles of Incorporation

1. Corporation name:

FADE SUCCESS HOLDINGS INC.

2. Name and physical address of its registered agent:

(The registered agent may be an individual resident in Wyoming, a domestic or foreign entity authorized to transact business in Wyoming, having a business office identical with such registered office. The registered agent must have a physical address in Wyoming. A Post Office Box or Drop Box is not acceptable. If the registered office includes a suite number, it must be included in the registered office address.)

CFGISTERED AGENTS INC. HIZN MAIN STE, STE 100, BUFFALO, WY 82834

3. Mailing address of the corporation:

3806A BLOOR STR W, APT 1. TORONTO, ON M9B6CZ CANADA

4. Principal office address:

3806A BLOOR STR W, APTI. TORONTO, ON M9B 6C2, CANADA

5. Number and class of shares the corporation will have the authority to issue:

ONE CLASS, 1000 SHARES

6. Incorporators (list names and addresses of each incorporator):

ALMAGLOBE GROUP INC. (FEDERAR INC. CANDA)
3806 A BLOOR STR W, APT 1.

TORONTO, ON M9B 6C2 CANADA

Received

Received

Received

Received

A 2015

DEC 1 4 20

7 Execution (all income of the LERAL INC. CATORIA)	
7. Execution (all incorporators must sign): ALMAGLOBE GROUP INC.	
Signature: Edill Flibelica bour Scre	Date: DEC 1, 2015
Print Name: EDITH SILVERHARBOUR	(mm/dd/yyyy)
director, officer	_
Signature:	Date:
Print Name:	(mm/dd/yyyy)
Signature:	Date: (mm/dd/yyyy)
Print Name:	(mm/accyyyy)
Contact Person: EDITH SILVERHARBOUR	
Daytime Phone Number: 647.925.1499 Email: esilverharbo	our Pogmail.
	com

Form 3830-4 (October 2013)

UNITED STATES DEPARTMENT OF THE INTERIOR BUREAU OF LAND MANAGEMENT

FORM APPROVED OMB NO.: 1004-0114 Expires: October 31, 2016

AFFIDAVIT OF ANNUAL ASSESSMENT WORK

WHEN RECORDED, MAIL DOCUMENT TO:
NAME: Edith Silverharbour/ Jade Success Holdings INC
ADDRESS: 3806A Bloor Str W, Apt 1
CITY, STATE, ZIP: Toronto, ON M9B6C2 Canada

FOR COUNTY RECORDER'S USE

	/ -
No. of Claims	\mathcal{Q}

x \$10/claim

Total due BLM \$ 60,00

TO ALL WHOM IT MAY CONCERN:

1. The undersigned certifies that at least \$100 per claim was expended for development, labor and improvements, or equivalent value added, as the annual assessment work for the assessment year ending September 1. 2016 for the following contiguous unpatented mining claim(s), located in the County of the State of Arizona.

	BLM Serial No.	Name of Claim	Tp Exa	Rg imple: 131	Sec N 5E 14	Mer MDM	County Recordation Book and Page No.	Date
	425083 ✓	Megan's Gold (20)	5N	12W	11	Gila & S	0	from 03/08/201
	405327 🗸	Boot Jack (20)	5N	12W	11	Gila & S		+
	437272	Summit Gold (20)	5N	12W	11	Gila & S		
1	405332	Free Gold/ south (20)	5N	12W	11	Gila & S		
	405535 🗸	Free Gold A (south) (18)	5N	12W	11	Gila & S		
	415227	Winding Wash(40)2 companies	6N	6W	28	Gila & S		to 03/13/2016
	7							
-								
							OHO	

CLOSED 405331

TO THE CHANGE OF THE STATE OF T

(Continued on page 2)

2. Type of labor and improvements (specify what was done and give the total value for that labor and improvement to show at least \$100 for each claim). If a geological, geochemical, or geophysical survey was performed, as per 30 U.S.C. 28-1, reference the title of the report of survey, give cost and date of the survey and report, and indicate it was filed with the County Recorder:

Description of Work Performed	Value of Work Performed	Date Work Was Performed
cleaning area from nature's and tourists' debris, maintain	>\$1000	from 03/08/2016
natural environment, surface works and improvements		to 03/13/2016
		daily 10-11 hours
		with hired help

3. Name and mailing address of each person who performed the labor and improvements:

Name (please print) Megan Silverharbour	Current Mailing Address (please print) 3806A Bloor Str W, Toronto, ON M9B 6C2 Canada
Mohan Velluppillai	346-2 Valhalla Inn Rd, Toronto, ON M9B 6C3
 Name and mailing address of endinerals contained therein. Be 	ach person who holds and claims the subject mining claim(s) for the valuable sure to indicate if there is a change of address:
Name (please print) Jade Success Holdings Inc	Current Mailing Address (please print) same address for the three:
Summit Exponential LLC	Edith Silverharbour/ Jade Success Holdings Inc
SASH Management Holdings LLC	

Summit Exponential LLC						
SASH Management Holdings LLC	3806A Bloor Str W, Apt 1, Toronto, ON M9B 6C2 Canada					
		0 32	<u>B</u>			
			3			
		5	REC			
	<u></u>	, &	Z			
		>				
		.	77			

5. The undersigned testifies that on the date of March 8-13+ new ones in progress, 2016, and months required by law were erected upon the subject claim(s), and all notices required by law were posted on the subject claim(s) or copies thereof were in place, and at said date, each corner monument bore or contained

foregoing statements are true	ty of perjury under the laws or	f the State of Arizona that
(Signature of person resp	consible for above statement)	Date:Au6us7 16,2016
Title 18 U.S.C. 1001 and 43 U.S. agency of the United States any fa	C. 1212 make it a crime for any person lse, fictitious or fraudulent statements or	knowingly and willfully to make to any department or representations as to any matter within its jurisdiction.
	Notary Block	
SUBSCRIBED AND SWORN TO	before me, this day o	of August 20 1.600
Зу.		
(Signature of Affi	anage 4	and the state of t
Title: Northey /com	(ON MARIO)	A. A
My Commission Expires:	1/2	
ny Commission Expires:	1/A CSUC # STO	
	AP CON	
	INICIPIDAL CONTROL OF	S Proposition of the Proposition
	INSTRUCTIONS	S STATE OF THE STA
1. This is an optional form the	lat may be used to satisfy the require	
	and that of about to satisfy the require	ements for the Bureau of Land Management (DI M
T T T T T T T T T T T T T T T T T T T	0.0.0.01/44 800 3011 \$ 1	Ed and the regulation of Land Management (BLM
3835). Since local and Stare located to ensure all ar	ate laws may vary, you should contact oblicable laws and requirements are a	Bd and the regulations thereunder (43 CFR part ct your local and State agencies where the claims
3835). Since local and Stare located to ensure all ap 2. The claimant(s) must fill i	ate laws may vary, you should contact policable laws and requirements are so the date in paragraph 1 for the applicable laws and requirements are so the date in paragraph 1 for the applicable laws and law the date in paragraph 1 for the applicable laws are so that the date in paragraph 1 for the applicable laws are so that the date in paragraph 1 for the applicable laws are so that the date in paragraph 1 for the applicable laws are so that the date in paragraph 1 for the applicable laws are so that the date in paragraph 1 for the applicable laws are so that the date in paragraph 1 for the applicable laws are so that the date in paragraph 1 for the applicable laws are so that the date in paragraph 1 for the applicable laws are so that the date in paragraph 1 for the applicable laws are so that the date in paragraph 1 for the applicable laws are so that the date in paragraph 1 for the applicable laws are so that the date in paragraph 1 for the applicable laws are so that the date in paragraph 1 for the applicable laws are so that the date in paragraph 1 for the applicable laws are so that the date in paragraph 1 for the applicable laws are so that the date in paragraph 1 for the applicable laws are so that the date in paragraph 1 for the date in t	Bd and the regulations thereunder (43 CFR part ct your local and State agencies where the claims
3835). Since local and Stare located to ensure all ap The claimant(s) must fill i where the claims are located	ate laws may vary, you should contact policable laws and requirements are so the date in paragraph 1 for the appled	But the Bureau of Land Management (BLM) and the regulations thereunder (43 CFR part of your local and State agencies where the claims satisfied. Ilicable assessment year and the county and state
 3835). Since local and State are located to ensure all approximate and state are located to ensure all approximate and state are located to ensure all approximate are located. All claim names, BLM ser listed for the claims pertain 	ate laws may vary, you should contact policable laws and requirements are so the date in paragraph 1 for the applied.	Sinches for the Bureau of Land Management (BLM) and the regulations thereunder (43 CFR part et your local and State agencies where the claims satisfied. Ilicable assessment year and the county and state original county recording information must be
 3835). Since local and State are located to ensure all aperate of the claims are located. The claimant(s) must fill in where the claims are located. All claim names, BLM ser listed for the claims pertained. The claimant(s) must come. 	ate laws may vary, you should contact policable laws and requirements are so the date in paragraph 1 for the applied. The date in paragraph 1 for the applied. The descriptions and contact the date in paragraph 2 listing all labor are police paragraph 2 listing all labor are solutions.	But the Bureau of Land Management (BLM) and the regulations thereunder (43 CFR part et your local and State agencies where the claims satisfied. Ilicable assessment year and the county and state original county recording information must be
 3835). Since local and Star are located to ensure all aperate and the claims are located. The claimant(s) must fill in where the claims are located. All claim names, BLM ser listed for the claims pertain. The claimant(s) must complement the subject mining. 	ate laws may vary, you should contact policable laws and requirements are so the date in paragraph 1 for the applied. The date in paragraph 1 for the applied. The value and date of the late of the late of the late.	In the Bureau of Land Management (BLM Bd and the regulations thereunder (43 CFR part et your local and State agencies where the claims satisfied. Ilicable assessment year and the county and state original county recording information must be improvements which was performed on or did there or improvements which was performed on or did there or improvements.
 3835). Since local and Stare located to ensure all aperate are located to ensure all in where the claims are located. All claim names, BLM ser listed for the claims pertain. The claimant(s) must complement the subject mining amount of labor or improver. 	ate laws may vary, you should contact policable laws and requirements are so the date in paragraph 1 for the applied. It is a law to the date in paragraph 1 for the applied. It is a law to the date of the law to the la	Side and the regulations thereunder (43 CFR part et your local and State agencies where the claims satisfied. Ilicable assessment year and the county and state original county recording information must be improvements which was performed on or did bor or improvements must also be listed. The total panditure must be seen the product of the product of the product of the panditure must be seen the product of the panditure must be seen the product of the product of the panditure must be seen the panditure must be seen to be seen to the panditure must be seen to the pandit
3835). Since local and State are located to ensure all approximate and state are located to ensure all approximate and state are located to ensure all approximate are located. The claim names, BLM ser listed for the claims pertain a listed for the claims pertain a listed for the claims pertain a listed for the subject mining amount of labor or improvement. The names and current mail and current mail	ate laws may vary, you should contact policable laws and requirements are son the date in paragraph 1 for the applied. The value and date of the late paragraph 2 listing all labor or inclaims. The value and date of the late ements can be listed, but the total expliciting addresses of the person(s) performs address of each owner (claims).	Side and the regulations thereunder (43 CFR part et your local and State agencies where the claims satisfied. Ilicable assessment year and the county and state original county recording information must be improvements which was performed on or did bor or improvements must also be listed. The total penditure must equal at least \$100 for each claim.
 3835). Since local and State are located to ensure all approximate are located to ensure all approximate are located to ensure all approximate are located. The claimant(s) must fill in the claim names, BLM sere listed for the claims pertain and the claim specific the subject mining amount of labor or improvent the subject mining amount of labor or improvent are subject mining amount of labor or improvent mail the subject mail mailing address shall be the 	ate laws may vary, you should contact oplicable laws and requirements are so the date in paragraph 1 for the applied. The date in paragraph 1 for the applied. The value and date of the late of the	Side and the regulations thereunder (43 CFR part et your local and State agencies where the claims satisfied. Ilicable assessment year and the county and state original county recording information must be improvements which was performed on or did bor or improvements must also be listed. The total penditure must equal at least \$100 for each claim.
 3835). Since local and Star are located to ensure all aperate and star are located to ensure all aperate and star located. The claimant(s) must fill in where the claims are located. All claim names, BLM ser listed for the claims pertains. The claimant(s) must complete the subject mining amount of labor or improved. The names and current mail mailing address shall be the Be sure to note if there has 	ate laws may vary, you should contact oplicable laws and requirements are son the date in paragraph 1 for the applied. The value and date of the late ements can be listed, but the total explicitly addresses of the person(s) performs address of each owner (claimant) e owner's address and not the address been a change of address.	Inches for the Bureau of Land Management (BLM Bd and the regulations thereunder (43 CFR part et your local and State agencies where the claims satisfied. Ilicable assessment year and the county and state original county recording information must be improvements which was performed on or did bor or improvements must also be listed. The total penditure must equal at least \$100 for each claim. Forming the labor shall be listed in paragraph 3. In of the claims shall be listed in paragraph 4. The iss of an agent or anyone representing the claimant.
 3835). Since local and Staare located to ensure all aperate of the claims are located. The claimant(s) must fill in where the claims are located. All claim names, BLM ser listed for the claims pertained. The claimant(s) must complete benefit the subject mining amount of labor or improved. The names and current mail mailing address shall be the Be sure to note if there has Paragraph 5 shall be complete erected, all notices were power. 	ate laws may vary, you should contact oplicable laws and requirements are son the date in paragraph 1 for the applied. The value and date of the labeled and contact of this assessment notice. The value and date of the labeled and addresses of the person(s) performing addresses of the person(s) performing address of each owner (claimant) to owner's address and not the addressed to show the date it was verified sted, and that corners were appropriated.	Inches for the Bureau of Land Management (BLM Bd and the regulations thereunder (43 CFR part et your local and State agencies where the claims satisfied. Ilicable assessment year and the county and state original county recording information must be improvements which was performed on or did bor or improvements must also be listed. The total penditure must equal at least \$100 for each claim. Forming the labor shall be listed in paragraph 3. In of the claims shall be listed in paragraph 4. The iss of an agent or anyone representing the claimant.
 3835). Since local and Stare located to ensure all aperate located for the claims are located. All claim names, BLM ser listed for the claims pertained. The claimant(s) must complete location in the subject mining amount of labor or improved. The names and current mail mailing address shall be the Be sure to note if there has paragraph 5 shall be complete located, all notices were possible. An exact legible reproduction. 	ate laws may vary, you should contact oplicable laws and requirements are son the date in paragraph 1 for the applied. The value and date of the labeled and the value and date of the labeled and addresses of the person(s) performing addresses of the person(s) performing addresses of each owner (claimant) to owner's address and not the addresses are change of address. The value and date of the labeled addresses of each owner (claimant) to owner's address and not the addresses are change of address. The value and date it was verified to show the date it was verified and that corners were appropriation or duplicate (other than microfilms).	Inches for the Bureau of Land Management (BLM Bd and the regulations thereunder (43 CFR part et your local and State agencies where the claims satisfied. Ilicable assessment year and the county and state original county recording information must be improvements which was performed on or did bor or improvements must also be listed. The total penditure must equal at least \$100 for each claim. Forming the labor shall be listed in paragraph 3. In of the claims shall be listed in paragraph 4. The iss of an agent or anyone representing the claimant. It that all monuments required by law were properly attely designated for all claims listed.
3835). Since local and Staare located to ensure all aperate located and the claims are located. 3. All claim names, BLM ser listed for the claims pertain listed for the claims amount of labor or improvement. 5. The names and current mail mailing address shall be the Be sure to note if there has leave to note if there has listed for the pertain listed for the claims are located for the	ate laws may vary, you should contact oplicable laws and requirements are son the date in paragraph 1 for the applied. The laws assessment notice, only the paragraph 2 listing all labor or it claims. The value and date of the latements can be listed, but the total experience address of each owner (claimant) in address of each owner (claimant) in a change of address. The value and the address of the person of the latements can be listed, but the total experience address of each owner (claimant) in a change of address. The value and the address of each owner (claimant) in a change of address.	Including the Bureau of Land Management (BLM Bd and the regulations thereunder (43 CFR part ct your local and State agencies where the claims satisfied. Ilicable assessment year and the county and state original county recording information must be improvements which was performed on or did bor or improvements must also be listed. The total penditure must equal at least \$100 for each claim. Forming the labor shall be listed in paragraph 3. In of the claims shall be listed in paragraph 4. The is of an agent or anyone representing the claimant. It that all monuments required by law were properly ately designated for all claims listed. In or other electronic media) of this affidavit or
 3835). Since local and Staare located to ensure all aperate are located. All claim names, BLM ser listed for the claims pertain a listed for the claims pertain amount of labor or improves. The names and current mail mailing address shall be the Be sure to note if there has a labor paragraph 5 shall be compled erected, all notices were possible another type of affidavit of must be filed with the BLM 	ate laws may vary, you should contact oplicable laws and requirements are son the date in paragraph 1 for the applied. The laws assessment notice, onling to this assessment notice, of the paragraph 2 listing all labor or it claims. The value and date of the latements can be listed, but the total expiling addresses of the person(s) performing address of each owner (claimant) to owner's address and not the address been a change of address. The value and date of the late end address of each owner (claimant) to owner's address and not the address been a change of address. The value and the address and not the address of each owner (claimant) to owner's address and not the address of the sea of the sea of the person or duplicate (other than microfilm assessment work that you file or will to nor before December 30 of the case.	Inches for the Bureau of Land Management (BLM Bd and the regulations thereunder (43 CFR part et your local and State agencies where the claims satisfied. Ilicable assessment year and the county and state original county recording information must be improvements which was performed on or did bor or improvements must also be listed. The total penditure must equal at least \$100 for each claim. Forming the labor shall be listed in paragraph 3. In of the claims shall be listed in paragraph 4. The iss of an agent or anyone representing the claimant. It that all monuments required by law were properly ately designated for all claims listed. In or other electronic media of this affidavit or all file in the county where each claim is located, belonder year in which the
3835). Since local and State are located to ensure all aperates are located. 2. The claimant(s) must fill is where the claims are located. 3. All claim names, BLM ser listed for the claims pertain and the claims pertain amount of labor or improves. The names and current mail mailing address shall be the Be sure to note if there has are paragraph 5 shall be completed, all notices were possible reproduction another type of affidavit of must be filed with the BLM. For mill or tunnel sites, a segment of the sure possible reproduction and the sure possible reproduction another type of affidavit of must be filed with the BLM.	ate laws may vary, you should contact oplicable laws and requirements are son the date in paragraph 1 for the applied. The laws assessment notice, only the paragraph 2 listing all labor or it claims. The value and date of the latements can be listed, but the total expiling addresses of the person(s) performing address of each owner (claimant) to owner's address and not the address been a change of address. The value and date of the latements can be listed, but the total expiling address of each owner (claimant) to owner's address and not the address been a change of address. The value are the address and that corners were appropriated to show the date it was verified sted, and that corners were appropriated on or duplicate (other than microfilm assessment work that you file or will on or before December 30 of the caparate notice of intent to hold must be a separate notice of intent to hol	Side and the regulations thereunder (43 CFR part ct your local and State agencies where the claims satisfied. Ilicable assessment year and the county and state original county recording information must be improvements which was performed on or did bor or improvements must also be listed. The total penditure must equal at least \$100 for each claim. Forming the labor shall be listed in paragraph 3. In of the claims shall be listed in paragraph 4. The is of an agent or anyone representing the claimant. It that all monuments required by law were properly ately designated for all claims listed. In or other electronic media of this affidavit or lifle in the county where each claim is located, allendar year in which the assessment year ends. be filed with the BLM on or before December 30.
3835). Since local and State are located to ensure all aperates are located. 2. The claimant(s) must fill is where the claims are located. 3. All claim names, BLM ser listed for the claims pertain and the claims pertain amount of labor or improves. The names and current mail mailing address shall be the Be sure to note if there has are paragraph 5 shall be completed, all notices were possible reproduction another type of affidavit of must be filed with the BLM. For mill or tunnel sites, a segment of the sure possible reproduction and the sure possible reproduction another type of affidavit of must be filed with the BLM.	ate laws may vary, you should contact oplicable laws and requirements are son the date in paragraph 1 for the applied. The laws assessment notice, only the paragraph 2 listing all labor or it claims. The value and date of the latements can be listed, but the total expiling addresses of the person(s) performing address of each owner (claimant) to owner's address and not the address been a change of address. The value and date of the latements can be listed, but the total expiling address of each owner (claimant) to owner's address and not the address been a change of address. The value are the address and that corners were appropriated to show the date it was verified sted, and that corners were appropriated on or duplicate (other than microfilm assessment work that you file or will on or before December 30 of the caparate notice of intent to hold must be a separate notice of intent to hol	Side and the regulations thereunder (43 CFR part ct your local and State agencies where the claims satisfied. Ilicable assessment year and the county and state original county recording information must be improvements which was performed on or did bor or improvements must also be listed. The total penditure must equal at least \$100 for each claim. Forming the labor shall be listed in paragraph 3. In of the claims shall be listed in paragraph 4. The is of an agent or anyone representing the claimant. It that all monuments required by law were properly ately designated for all claims listed. In or other electronic media of this affidavit or lifle in the county where each claim is located, allendar year in which the assessment year ends. be filed with the BLM on or before December 30.
3835). Since local and State are located to ensure all aperates are located. 2. The claimant(s) must fill is where the claims are located. 3. All claim names, BLM ser listed for the claims pertain and the claims pertain amount of labor or improved. 5. The names and current mail mailing address shall be the Be sure to note if there has are to note if there has are paragraph 5 shall be completed, all notices were possible another type of affidavit of must be filed with the BLM for mill or tunnel sites, a segment of the state and segments for files.	ate laws may vary, you should contact oplicable laws and requirements are son the date in paragraph 1 for the applied. The laws assessment notice, only the paragraph 2 listing all labor or it claims. The value and date of the latements can be listed, but the total expiling addresses of the person(s) performing address of each owner (claimant) to owner's address and not the address been a change of address. The value and date of the latements can be listed, but the total expiling address of each owner (claimant) to owner's address and not the address been a change of address. The value are the address and that corners were appropriated to show the date it was verified sted, and that corners were appropriated on or duplicate (other than microfilm assessment work that you file or will on or before December 30 of the caparate notice of intent to hold must be a separate notice of intent to hol	Side and the regulations thereunder (43 CFR part ct your local and State agencies where the claims satisfied. Ilicable assessment year and the county and state original county recording information must be improvements which was performed on or did bor or improvements must also be listed. The total penditure must equal at least \$100 for each claim. Forming the labor shall be listed in paragraph 3. In of the claims shall be listed in paragraph 4. The is of an agent or anyone representing the claimant. It that all monuments required by law were properly ately designated for all claims listed. In or other electronic media of this affidavit or lifle in the county where each claim is located, allendar year in which the assessment year ends. be filed with the BLM on or before December 30.
3835). Since local and State are located to ensure all aperates are located. 2. The claimant(s) must fill is where the claims are located. 3. All claim names, BLM ser listed for the claims pertain and the claims pertain amount of labor or improved. 5. The names and current mail mailing address shall be the Be sure to note if there has are to note if there has are paragraph 5 shall be completed, all notices were possible another type of affidavit of must be filed with the BLM for mill or tunnel sites, a segment of the state and segments for files.	ate laws may vary, you should contact oplicable laws and requirements are son the date in paragraph 1 for the applied. The laws assessment notice, only the paragraph 2 listing all labor or it claims. The value and date of the latements can be listed, but the total expiling addresses of the person(s) performing address of each owner (claimant) to owner's address and not the address been a change of address. The value and date of the latements can be listed, but the total expiling address of each owner (claimant) to owner's address and not the address been a change of address. The value are the address and that corners were appropriated to show the date it was verified sted, and that corners were appropriated on or duplicate (other than microfilm assessment work that you file or will on or before December 30 of the caparate notice of intent to hold must be a separate notice of intent to hol	and the regulations thereunder (43 CFR part et your local and State agencies where the claims satisfied. Ilicable assessment year and the county and state original county recording information must be improvements which was performed on or did bor or improvements must also be listed. The total penditure must equal at least \$100 for each claim. Forming the labor shall be listed in paragraph 3. In of the claims shall be listed in paragraph 4. The iss of an agent or anyone representing the claimant. That all monuments required by law were properly ately designated for all claims listed. In or other electronic media) of this affidavit or all file in the county where each claim is located, allendar year in which the assessment year ends.

United States Department of the Interior Bureau of Land Management

Receipt

DIV OF LANDS, MINRLS & ENERGY ONE N CENTRAL AVE PHOENIX, AZ 85004 -4427 Phone: 602-417-9200

No:

3635159

Transaction #: 3738999

Date of Transaction: 08/19/2016

CUSTOMER:

JADE SUCCESS HOLDINGS INC 3806A BLOOR ST W APT 1 TORONTO,ON M9B 6C2 CA

LINE #	QTY	DESCRIPTION	REMARKS	UNIT PRICE	TOTAL
1	1.00	LOCATABLE MINERALS / MINING CLAIMS-NOT NEW-UNADJUD,ONE AUTH NO. ONLY / MINING CLAIM MONEY RECEIVED CASES: AMC425083/\$60.00	WAIVER 2017 - 6 / POL 2016 - 6	- n/a -	60.00
2	1.00	LOCATABLE MINERALS / LOCATABLE MINERALS-SUSPENSE / PENDING ADJUDICATION-ONE WEEK ONLY		10.00	10.00
			TOTA	AL:	\$70.00

		PAYMENT INFORMATION		
1	AMOUNT:	50.00	POSTMARKED:	08/17/2016
	TYPE:	CHECK	RECEIVED:	08/18/2016
	CHECK NO:	287		
	NAME:	ALMAGLOBE GROUP INC 125 S KING ST JACKSON WY 83001 US		
2	AMOUNT:	20.00	POSTMARKED:	08/17/2016
	TYPE:	CHECK	RECEIVED:	08/18/2016
	CHECK NO:	288		
	NAME:	ALMAGLOBE GROUP INC 125 S KING ST JACKSON WY 83001 US	INT	ERE
			AUG	2 3 2016
7		REMARKS	No.	

This receipt was generated by the automated BLM Collections and Billing System and is a paper representation of a portion of the official electronic record contained therein.



BILL THIRD PARTY

TOOF LAND MANAGEMENT (BLM) US DEPARTMENT OF THE INTERIOR BUREA (SM) 54JHJ370114EB ONE NORTH CENTRAL AVE SUITE 800

PHOENIX AZ 85004 (602) 417-9200 R

REF: 100847KHIC5756967



TRK# 7838 4457 3267

10:30A INTL PRIORITY

NH ZSYA

85004 AZ-US PHX



Insert shipping aucumon. Insérez les documents d'expédition.

Ne pas expédier de liquides, de sang ou d'échantillons de diagnostic dans cet emballage

© 2012 FedEx 142947 REV 1/12



earthsmart

FedEx carbon-neutral envelope shipping Expédition d'enveloppe FedEx carboneutre Align top of FedEx Express® shipping label here. Placez le côté supérieur de l'étiquette d'expédition FedEx Express™ ici.

Envelope Enveloppe

PHOENIX, ARIZOHA

PUP A BY WIN AND

BLM AZ STATE OFFICE

Authorized Date 10/04/2016
Instructions to Accounts AZ BLM REFUND \$10, TO ALMAGLOBE GROUP INC, FOR OVERPAYMENT OF FEES ON AMC425083, RECEIPT # 3635159. RM
Login ID 6222
Entry Date 10/04/2016
Total Amount \$10.00

Form 3830-2 (October 2013)

DEPARTMENT OF THE INTERIOR BUREAU OF LAND MANAGEMENT

MAINTENANCE FEE WAIVER CERTIFICATION



OMB NO. 1004-0114

Expires: October 31, 2016

SEE INSTRUCTIONS ON PAGE 2

	This small miner waiver is filed for the assessment year beginning on September 1, and ending on September 1,
2.	The undersigned and all related parties owned ten or fewer mining claims, mill, or tunnel sites located and maintained on Federal lands in the United States of America on September 1.
	of America on September 1 1/6/10

3. The undersigned have performed the assessment work required by law for each mining claim listed prior to filing this waiver and understand that by filing this form, the undersigned must file an affidavit of assessment work with the Bureau of Land Management (BLM) by the December 30th following the filing of this waiver.

The undersigned understand that if the assessment work obligation has not yet come due under 30 U.S.C. 28 (for those claims in their first assessment year only), a notice of intent to hold reciting this condition must be recorded by the December 30th following the filing of this waiver.

The undersigned understand that mill and tunnel sites may also be listed on this waiver and be waived from payment of the maintenance fee, and that a notice of intent to hold for these sites is required to be filed with the BLM by the December 30th following the filing of this waiver.

 The undersigned understand and acknowledge that pursuant to 43 U.S.C. 1212 and 18 U.S.C. 1001 document with the BLM may result in a fine of up to \$250,000, a prison term not to exceed five year. The mining claims, mill or tunnel sites for which this waiver from payment of the maintenance fee. 	ears, or both.
CLAIM OR SITE NAME	BLM RECORDATION SERIAL NUMBER
MEGAN'S GOLD	AMC 425083
ROOT FACY GOLD	AMC 405327
3.	
4.	
5.	2011 PH
5.	0 0
7.	N. CT TRE
8.	22 22
).	VE R
10.	20
The owner(s) (claimants) of the above mining claims and sites are:	D O O
EDITH CHASPHORE OUR	OMING COMPANY) Edire Frederication
3806 A BLOOK STR WAR TORONTO ON MIGHE TORONTO ON MIGHE TORONTO ON MIGHE TORONTO (Owner's Mailing Address)	(Owner's Signature) (Oity) (State) (Zip Code)
SUMMIT EXPONENTIAL LLC EDITH SILVERHARBOUR, CEO E	Edith fillverhoutour
3806A BLOOK STRW, APTI TOR	(Owner's Signature) ONTO ON M9356C
(Owner's Mailing Address)	(City) CAND(State) (Zip Code)
(Owner's Name - Please Print)	(Owner's Signature)
(Owner's Mailing Address)	(City) (State) (Zip Code)
(Owner's Name - Please Print)	(Owner's Signature)
(Owner's Mailing Address)	(City) (State) (Zip Code)
(Continued on page 2)	

Form 3830-2 (October 2013)

UNITED STATES

DEPARTMENT OF THE INTERIOR BUREAU OF LAND MANAGEMENT,



FORM APPROVED OMB NO. 1004-0114

Expires: October 31, 2016

MAINTENANCE FEE WAIVER CERTIFICATION

SEE	INIST	RUC	TIONS	ONP	AGE 2

SEE INSTRUCTIONS ON PAGE 2			
 This small miner waiver is filed for the assessment year beginning on September 1, The undersigned and all related parties owned ten or fewer mining claims, mill, or of America on September 1, 		on September 1, d maintained on Federal land	s in the United States
3. The undersigned have performed the assessment work required by law for each min		0	,
the undersigned must file an affidavit of assessment work with the Bureau of Land 4. The undersigned understand that if the assessment work obligation has not yet com			
a notice of intent to hold reciting this condition must be recorded by the December			irst assessment year only),
5. The undersigned understand that mill and tunnel sites may also be listed on this wa	iver and be waived from	n payment of the maintenance	e fee, and that a notice of
intent to hold for these sites is required to be filed with the BLM by the December 3. The undersigned understand and acknowledge that pursuant to 43 U.S.C. 1212 and			ctitions or fraudulent
document with the BLM may result in a fine of up to \$250,000, a prison term not to			citious, or maduatent
7. The mining claims, mill or tunnel sites for which this waiver from payment of the r	maintenance fees is req	uested are:	
CLAIM OR SITE NAME		BLM RECORDATION	SERIAL NUMBER
1. MEGANS GOLD (LA PAZ)	425083	40,083	,
2. BOOT FACK BOLD		405327	
3.			
4.			
5.		70	2
6.			CT de
7.		ar night partition	6 B
8.		*	28
9.	2	ŽĮ.	T IS
10.		N	# A
The owner(s) (claimants) of the above mining claims and sites are:	(WYOMIN	6 COMPARI	tar /0
ALMAGIORE GROUP INC	100		
SUMMIT EXPONENTI AL LIC	- Edith	L'elvarou	bour
(Owner's Name - Please Print)		(Owner's Signature)	
3806A BLOOK STR W, APT I T	DEONTO	ONT	ARIO M936C
(Owner's Mailing Address)	(City)	CANE	(Zip Code)
(Owner's Name - Please Print)		(Owner's Signature)	
(0) 11 (11)	4 4 4 4 4 4 4 4 4 4 4 4 4 4 4 4 4 4 4 4		

(Owner's Mailing Address)	(City)		(State)	(Zip Code)
(Owner's Name - Please Print)		(Owner's S	Signature)	
(Owner's Mailing Address)	 (City)		(State)	(Zip Code)
(Owner's Name - Please Print)	 ,	(Owner's S	Signature)	
(Owner's Mailing Address)	 (City)		(State)	(Zip Code)
Continued on page 2)				

Form 3830-2 (January 2004)

UNITED STATES DEPARTMENT OF THE INTERIOR BUREAU OF LAND MANAGEMENT

A.

405325 425083

FORM APPROVED OMB NO. 1004-0114 Expires: December 31, 2006

MAINTENANCE FEE WAIVER CERTIFICATION

SEE INSTRUCTIONS ON REVERSE

- 1. This small miner waiver is filed for the assessment year beginning at noon on September 1,2015 and ending at noon on September 1,2016.
- 2. The undersigned and all related parties owned ten or fewer mining claims, mill, or tunnel sites located and maintained on Federal lands in the United States of America on September 1, 2015.
- 3. The undersigned have performed the assessment work required by law for each mining claim listed prior to filing this waiver and understand that by filing this form; an affidavit of assessment work must be recorded by the December 30th following the filing of this waiver.
- 4. The undersigned understand that if the assessment work obligation has not yet come due under 30 U.S.C. 28 (for those claims in their first assessment year only); a notice of intent to hold reciting this condition **must** be recorded by the December 30th following the filing of this waiver.
- 5. The undersigned understand that mill and tunnel sites may also be listed upon this waiver and be waived from payment of the maintenance fee; and that a notice of intent to hold for these sites is required to be recorded by the December 30th immediately following the filing of this waiver.
- 6. The undersigned understand and acknowledge that pursuant to 43 U.S.C. 1212 and 18 U.S.C. 1001; the filing or recording of a false, fictitious, or fraudulent document with the Bureau of Land Management may result in a fine of up to \$250,000, a prison term not to exceed five years, or both.

	CLAIM OR SITE NAI	ME			BLM RECOR	DATION	SERIA	L NUMBER
1 BOOT F	ACK GO	LD			405	137	7	
2. MEGAN'S	SGOLD				h2.	50.	83	
3.					-			
4.								
5.								4.6
6.								et
7.								
8.								
9.								
10.								
The owner(s) (claimants) of the SUMM) 7	XPONENT		10	F.	My Sil	ing, l	liai	bou
Owner's ADDR	Name - Please Print) SS _ 3806 R eet or P.O. Box) SS _ A D		OR :		(Owner's Signal Control of Contro	eon	77C M 8 C	ON ON BEG
(Owner's ADDE) (Street) AC (City) ALMAGLOS	Name - Please Print) BSS_3806 R cet or P.O. Box) (State)	BLOC DRESS	OR:	STR	(Owner's Signature of Control of	SN.	JTC M 9 C 8J K	ON O
(Owner's ADDE) (Street) AC (City) ALMAGLOS (Owner's Conner's Conn	Name - Please Print) BSS_3806 R cet or P.O. Box) (State) (State) Name - Please Print)	BLOC DRESS (Zip Code)	DR:	STR	(Owner's Signal Control of Contro	SN.	SJK	ON ON
(Owner's CONTENSE ADDE) (Str (Str (City) ALMAGLOS (Owner's	Name - Please Print) BSS_3806 R eet or P.O. Pox) (State) (State) Name - Please Print) 25523806 R eet or P.O. Pox)	DRESS (Zip Code) INC PRIOR	OR S	STR	(Owner's Signature of Control of	SN.	JTC M 9 SJK SJK OP	ONTO
(Owner's Corp.) (Owner's Corp.) (City) ALMAGLOB (Owner's ALLUG ADD) (Str.) (Str.) (City)	Name - Please Print) BSL 3806 R eet or P.O. Box) (State) (State) Name - Please Print) 2552 3806 eet or P.O. Box) J S Coolobo	DRESS (Zip Code) INC B BLOG	DR S	STR	(Owner's Signature of Control of	SN.	OP M	ON ON THE SERVICE SERV
(Owner's ALMAGLOS (Owner's MALLING ADD) (Str	Name - Please Print) BSL 3806 R eet or P.O. Box) (State) (State) Name - Please Print) 2552 3806 eet or P.O. Box) J S Coolobo	DRESS (Zip Code) INC PRIOR	DR STORE	STR	(Owner's Signature of Control of	SN.	SIX OR M	ON 1360 ON 1360 936
(Owner's Corp.) (Owner's Corp.) (City) ALMAGLOB (Owner's ALLUG ADD) (Str.) (Str.) (City)	Name - Please Print) BS-: 3806 R eet or P.O. Box) (State) (State) Name - Please Print) 2-55'-3806 eet or P.O. Box) (State)	DRESS (Zip Code) INC B BLOG	DR STORES	STR	(Owner's Signature of Control of	SN.	OP M	0,0N 08 08 08 0N 936
(Owner's City) ALMAGLOS (Owner's MALLING ADD) (Str (City) (City) (Owner's (Owner's (Str (St	Name - Please Print) BS-: 3806 R eet or P.O. Box) (State) (State) Name - Please Print) CESS: 3806 eet or P.O. Box) (State)	DRESS (Zip Code) INC B BLOG	DR STORES	STR	(Owner's Signature of Control of	Solver Spanner	OP M	0,0N 08 08 08 08 08 08
(Owner's Corner's Conner's (Owner's Conner's Con	Name - Please Print) BS-1 3806 R eet or P.O. Box) (State) (State) Name - Please Print) (State) (State)	DRESS (Zip Code) INC B BLOG	OR S	STR	(Owner's Signature of Constant	Solver Spanner	OP M	0,0N 08 08 08 08 08 08
(Owner's Corner's Conner's (Owner's Conner's Con	Name - Please Print) BS _ 3806 R eet or P.O. Pox) (State) Name - Please Print) 25 S _ 38 O6 eet or P.O. Box) [State] (State)	DRESS (Zip Code) INC B BLOG	DR STANTS	STR	(Owner's Signature of Constant	Solver Spanner	OP M	ON BECEIVE OF BLM AZ STATE
(Owner's Corner's Conner's (Owner's Conner's Con	Name - Please Print) BS-: 3806 R eet or P.O. Box) (State) Name - Please Print) Sector P.O. Box) (State) Name - Please Print) Rector P.O. Box)	DRESS (Zip Code) INC B BLOG	DR STORES	STR	(Owner's Signature of Constant	Solver Spanner	OR	0,0N 08 08 08 08 08 08

Form 3830-2 (January 2004)

UNITED STATES DEPARTMENT OF THE INTERIOR BUREAU OF LAND MANAGEMENT

405325 425083

FORM APPROVED OMB NO. 1004-0114 Expires: December 31, 2006

MAINTENANCE FEE WAIVER CERTIFICATION

SEE INSTRUCTIONS ON REVERSE

1. This small miner waiver is filed for the assessment year beginning at noon on September 1,2015 and ending at noon on September 1,2015.

The undersigned and all related parties owned ten or fewer mining claims, mill, or tunnel sites located and maintained on Federal lands in the United States of America on September 1, 2015.

3. The undersigned have performed the assessment work required by law for each mining claim listed prior to filing this waiver and understand that by filing this form; an affidavit of assessment work must be recorded by the December 30th following the filing of this waiver.

4. The undersigned understand that if the assessment work obligation has not yet come due under 30 U.S.C. 28 (for those claims in their first assessment year only); a notice of intent to hold reciting this condition must be recorded by the December 30th following the filing of this waiver.

5. The undersigned understand that mill and tunnel sites may also be listed upon this waiver and be waived from payment of the maintenance fee; and that a notice of intent to hold for these sites is required to be recorded by the December 30th immediately following the filing of this waiver.

The undersigned understand and acknowledge that pursuant to 43 U.S.C. 1212 and 18 U.S.C. 1001; the filing or recording of a false, fictitious, or fraudulent document with the Bureau of Land Management may result in a fine of up to \$250,000, a prison term not to exceed five years, or both.

7. The mining claims, mill or tunnel sites for which this waiver from payment of the maintenance fees is requested are:

1911NG ADD (Str 162 (City) (Owner's	's Name - Please Print) (State) (Zip Code)	(Owner's Signature) STR W PPT, TORONTO ON CANADA MSB6 (Owner's Signature)
1911NG ADD (Str 162 (City) (Owner's	treet or P.O. Box) (State) (STE WI PPTI, TORONTO ON, CANADA MSB6
APLING ADD Street agent 1621 Con	treet or P.O. Box) Let S. 3806 A BLOOP treet or P.O. Box) (State) (State) (Zip Code)	STE WI PPTI, TORONTO ON, CANADA MABGO WY 82001 = =================================
APPLING ADD (Str	treet or P.O. Box)	STE WI PPTI, TORONTO
LALLING ADD	reet or P.O. Box)	(Owner's Signature) STE W PPT1, TORONTO
ALMAGLOS (Owner)		(Owner's Signature)
ALMA6LO3	DEGREUP INC FA	ille to the liver of the same
	PERONIA IN O C.	
(City)	(State) (Zip Code)	998 VEGAS DE CANTS AS VEGAS NV 89108
- (St	GENTS ADDRESS:	APT 1 1 M 9 3 6 C
UNG ADDR	CESS: 3806 A BLOOK	STR W. TORONTO ON
SUMMIT F	EXPONENTIAL 11C	Edik filvedarbon
	the above mining claims and sites are:	
9.		
8.		
7.		
6.		
5.		
4.		
3.	's GOLD	125083
2.	FACK GOLD	405367
1. BOOT 3		

(Owner's Name - Please Print)	(Own	er's Signature)	
(Street or P.O. Box)	(City)	(State)	(Zip Code)
(Owner's Name - Please Print)	(Own	er's Signature)	
(Street or P.O. Box)	(City)	(State)	(Zip Code)
(Owner's Name - Please Print)	- (Own	er's Signature)	
(Street or P.O. Box)	(City)	(State)	(Zip Code)
(Owner's Name - Please Print)	(Own	er's Signature)	
(Street or P.O. Box)	(City)	(State)	(Zip Code)

INSTRUCTIONS

- This certification is made under the provisions of § 1744 of Title 43 and § 28-28k of Title 30 of the United States Code; and the regulations thereunder (43 CFR Part 3830).
- The claimant(s) must fill in the dates in paragraph 1 for the beginning and ending of the assessment year for which this waiver is sought.
- The claimant(s) must fill in the date in paragraph 2 for the beginning of the assessment year for which this waiver is sought.
- All claim and site names and Bureau of Land Management (BLM) serial numbers must be listed for the mining claims, mill sites, and tunnel sites for which the waiver is sought.
- All owners of the mining claims, mill sites, and tunnel sites and their addresses must be given.
- 6. This waiver form must be signed by all the claimants or their designated agent, in original form. If an agent is designated, a notarized designation of agent, signed by all of the claimants with proper address given, must be submitted with this waiver.
- 7. This form **must** be filed no later than September 1st for the upcoming assessment year in the BLM State Office where the mining claims or sites are recorded, or the waiver cannot be granted by the BLM. (Example: to obtain a waiver for the assessment year 2000, which begins at noon on September 1, 1999, you **must** qualify for and file for a waiver no later than September 1, 1999, in the proper BLM State Office).
- 8. For all mining claims which require assessment work, you must record an affidavit of labor on or before the December 30th immediately following the filing of this waiver. For all other mining claims or sites waived, you must record a notice of intent to hold on or before the December 30th immediately following the filing of this waiver.
- Mill and tunnel sites may also be listed upon this waiver and be waived from payment of the maintenance fee. A notice of intent to hold for these sites is required to be filed by the December 30th following the filing of this waiver.

NOTICE/BURDEN HOURS STATEMENT

The Privacy Act of 1974, as amended, and the regulation in 43 CFR 2.48(d) provide that you be furnished the following information in connection with the information required by this certification of waiver from rental fees.

AUTHORITY: 30 U.S.C. 28-28k; 43 U.S.C. 1201, 1457, 1740, and 1744; and 43 CFR 3830

PRINCIPLE PURPOSE: This information is to be used to verify that the owner(s) (claimants) of a mining claim has complied with 30 U.S.C. 28f and is entitled to perform assessment work in lieu of paying the maintenance fee for the mining claims listed on this form.

ROUTINE USE: (1) Adjudication of the claimant(s) certification of waiver from paying the maintenance fee otherwise required by 30 U.S.C. 28f. (2) Disclosure may be made to appropriate Federal agencies when location is made within the agency's geographic area of responsibility. (3) Information from the record and/or the record will be transferred to the appropriate Federal, State, or local agency, or member of the public in response to a specific request for pertinent information. (4) Information may also be provided to the Department of Justice or in a proceeding before a court or adjudicative body; or to Federal, State, local or foreign agencies when needed for enforcement of civil or criminal codes or applicable regulations concerning title rights upon the public land.

EFFECT OF NOT PROVIDING INFORMATION: Disclosure of this information is required by 30 U.S.C. 28f and 43 CFR Part 3830 for those qualified claimants wishing to take the small miner waiver allowed. Failure to supply the information required in this form to support the claimants certification of waiver from payment of the otherwise required maintenance fees will result in the waiver being disallowed and the mining claims subject to forfeiture by BLM under 30 U.S.C. 28i.

The Paperwork Reduction Act of 1995 requires us to inform you that:

This information is being collected to allow the BLM to determine if you qualify for a waiver from the payment of \$100 per mining claim or site maintenance fee established in 30 U.S.C. 28f and the implementing regulations at 43 CFR 3830. A response to this request is required in accordance with the statute to obtain your benefit

BLM would like you to know that you do not have to respond to this, or any other, Federal agency-sponsored information collection unless it displays a currently valid OMB control number.

Public reporting burden for this form is estimated to average 8 minutes (0.133 hours) per response, including time to review instructions, gathering and maintaining data, and completing and reviewing the form. Direct comments regarding this burden estimate, or any other aspect of this form to the U.S. Department of the Interior, Bureau of Land Management (1004-d114) Bureau Information Collection Clearance Officer (WO-630), Mail Stop 40.1 LS, 1849 C St, N.W., Washington, D.C. 20240.

FOR OFFICIAL USE ONLY

ATTN: BUREAU OF LAND MANAGEMENT - ARIZONA

Mining Claims Office Arizona State Office One North Central Avenue, Suite 800 Phoeniz, AZ 85004-4427

To Whom it May Concern

This is a cover letter for the attachments.

Attached is the filing for the AFFIDAVIT OF PERFORMANCE OF ANNUAL WORK.

Attachments signed in front of a notary public by:

Summit Exponential (Nevada) LLC./(Edith Silverharbour, CEO), whose official address is: 5348 Vegas Dr, Las Vegas, NV 89108

and its mailing address is (We would like to ask you to send the filed documentation back):

3806A BLOOR STR W TORONTO, ON M9B 6C2 CANADA.

Our phone number **changed** to 647-925-1499 and also skype: 702-475-5847.

Representatives of Summit Exponential LLC., and a hired friend went to Arizona on May 1, 2015 (have airplane tickets, hotel and rental car receipts and also the people we asked for helping us can prove that we were there, please let us know if it is necessary and we are happy to send the copies). Representative of Almaglobe Group Inc. stayed until May 10, 2015 and performed lots of maintenance work.

Regards,

Edith Libertalion

Edith Silverharbour Almaglobe Group Inc 3806A Bloor Str W Toronto, ON M9B 6C2 Canada.

almaglobe@gmail.com

647-925-1499

Attachments: Affidavit of Performance of Annual Work

ALMAGLOBE GROVE INC.
CHEYENNE, KYDDI 11 (2001
ALMAGLOBE DATAL, ACCIONAL
USA EIN 45-4533333

SUMMIT EXPONEYTING 5348 VEGES TE TE TE TE LAS VLGAS, HV 631.0

BLM AZ STATE OFFICE

7015 AUG 11 A 9:15

PHOETTAL ARIZONA

Form 3830-4 (October 2013)

(Continued on page 2)

UNI USTATES DEPARTMENT USTATES THE INTERIOR BUREAU OF LAND MANAGEMENT

WHEN RECORDED, MAIL DOCUMENT TO:

NAME: EDITH SILVER HARBOUR

AFFIDAVIT OF ANNUAL ASSESSMENT WORK

FORM APPROVED OMB NO.: 1004-0114 Expires: October 31, 201

Expires: October 31, 2016 405325 425083

	ING	1000 m. 00 m	70 1111	l				
	ADDRESS: <u>58</u>	106A BLOOKS	NE W	<u> </u>				
	OPI	170000 1700	Λ <i>I</i>					
		IP: TORONTO, O	0.70			OR CO	UNTY RECORDER'S	IISF
	M9B 6	C2 CAN	HUH					
F6.	AGENT'S	ADDRESS: 10	21 LE	NTRAL	AVE	CHE	No. of Claims	
191	IMMIT E	ADDRESS: 10 X PONENTIAL DE STE W, TORO		L/EI	1714	HAPI	S10/claim	The state of the s
, 58 . 58	OG P BLOO	DE STE WITORO	NIO	DAL M	9 B G	CZ	Total due DI M C	
Jup 1	TO ALL WHO	MIT MAY CONCEDN.	,	-	CAN	ADA	L lotal due BLIVI 5	
epi sh	beed affect	MIT MAY CONCERN: : 5348 VEGAS I	DR. LF	ASVE	GAS,	NV	89108	
1	1. The unders	igned certifies that at le	east \$100) per cl	aim wa	is expei	nded for developmen	t, labor and
		nts, or equivalent value ad						
		1, 2015 for the following				i mining	claim(s), located in the	ne County of
	LA PA	<u>した</u> , in the Stat	te of Ak	2120N	JA_		•	
		·						
1	77.7.7.0	N	Тр	Rg	Sec	Mer	County Recordation	
<u> </u>	BLM Serial No.	Name of Claim	EXS	mple: 13N	3E 14 N	IDM	Book and Page No.	Date
D	4052)ユ	ーー・フィクレ						
- L	1100 754	BOOT JACK	SN	12 W	11			XOCT 29,2
5				 	11		<i>®</i> &	
		MEGANS GOLD		12 W			® ≥	XOCT 29,2
				 			<i>® ∑</i>	
				 			6	
				 			€	
2				 			® ∑	
2				 			€	
2				 			60 2	
2		HEGANS GOLD		 			€	
2				 			70 11	
		HEGANS GOLD		 			PHOE	

2. Type of labor and improvements (specify what was done and give the total value for that labor and improvement to show at least \$100 for each claim). If a geological, geochemical, or geophysical survey was performed, as per 30 U.S.C. 28-1, reference the title of the report of survey, give cost and date of the survey and report, and indicate it was filed with the County Recorder:

Description of Work Performed	Value of Work Performed	Date Work Was Performed
101: 1010 7: 11 0 0 0 0 10 0 0 0 0 0 0 0 0 0 0 0 0	MORE THAN \$100/MINE	(MA41-
	8DA45/8×6H	JOES 12013

3. Name and mailing address of each person who performed the labor and improvements:

Name (please print)	Current Mailing Address (please print)	
EDITH SILVERHARBO	JE/ 3806A BLOOP STE W	LAPT 1
MEGAN SILVERHARBOU	JESTORONTO, ON M936C	2. CANADA
HIRED FRIEND	TORONTO (WEST MALL)	LCANADA
	(11,7)	// Ci/10 //= 1 /

4. Name and mailing address of each person who holds and claims the subject mining claim(s) for the valuable minerals contained therein. Be sure to indicate if there is a change of address:

① ②	Name (please print) ALMAGLOBE GROUP INC SUMMIT EXPONENTIP LLC	Current Mailing Address (please print) 3806 A BLOOK STE TORONTO, ON HL MGB 6C 2 CAN	2 W APT
5.	The undersigned testifies that on the or required by law were erected upon the su subject claim(s) or copies thereof were in	date of, 20, and all notices required by law were place, and at said date, each corner monument bo	RECEIVENTS AND SILVENTS A monuments a monuments a posted on the re or contained 5

markings sufficient to appropriately designate the corner of the claim to which it pertains and the name of th claim(s).
I hereby certify under penalty of perjury under the laws of the State of that the foregoing statements are true and correct:
(Signature of person responsible for above statement) Date: AUG 0 7 2015
Title 18 U.S.C. 1001 and 43 U.S.C. 1212 make it a crime for any person knowingly and willfully to make to any department or agency of the United States any false, fictitious or fraudulent statements or representations as to any matter within its jurisdiction.
Notary Block AUG 0 7 2015
By: EDTH SILVERHARROUR (Signature of Affiant) SUBSCRIBED AND SWORN TO before me, this day of (Signature of Affiant) AUCUTATION (Signature of Affiant)
Title: Notary Public Son Bathurst Street, Suite 404
Lawyer - No Expiry
INSTRUCTIONS
 This is an optional form that may be used to satisfy the requirements for the Bureau of Land Management (BLM) under the provisions of 43 U.S.C. §1744 and 30 U.S.C. §28-28d and the regulations thereunder (43 CFR part 3835). Since local and State laws may vary, you should contact your local and State agencies where the claims are located to ensure all applicable laws and requirements are satisfied. The claimant(s) must fill in the date in paragraph 1 for the applicable assessment year and the county and state where the claims are located. All claim names, BLM serial numbers, legal descriptions, and original county recording information must be listed for the claims pertaining to this assessment notice. The claimant(s) must complete paragraph 2 listing all labor or improvements which was performed on or did benefit the subject mining claims. The value and date of the labor or improvements must also be listed. The total amount of labor or improvements can be listed, but the total expenditure must equal at least \$100 for each claim. The names and current mailing addresses of the person(s) performing the labor shall be listed in paragraph 3. The name and current mailing address of each owner (claimant) of the claims shall be listed in paragraph 4. The mailing address shall be the owner's address and not the address of an agent or anyone representing the claimant. Be sure to note if there has been a change of address. Paragraph 5 shall be completed to show the date it was verified that all monuments required by law were properly erected, all notices were posted, and that corners were appropriately designated for all claims listed. An exact legible reproduction or duplicate (other than microfilm or other electronic media) of this affidavit or another type of affidavit of assessment work that you file or will file in the county where each claim is located, must be filed with the BLM on or before December 30 of the cal
Continued on page 4) (Form 3830—Dage 3)

United States Department of the Interior Bureau of Land Management

Receipt

LANDS/RECREATION & PLANNING ONE N CENTRAL AVE PHOENIX, AZ 85004 -2203 Phone: 602-417-9200

No:

3365248

Transaction #: 3463307

Date of Transaction: 08/12/2015

CUSTOMER:

SUMMIT EXPONENTIAL LLC

360A BLOOR STR

W TORONTO,ON M9B 6C2 CA

LINE #	QTY	DESCRIPTION	REMARKS	UNIT PRICE	TOTAL
1	1.00	LOCATABLE MINERALS / MINING CLAIMS-NOT NEW-UNADJUD,ONE AUTH NO. ONLY / MINING CLAIM MONEY RECEIVED CASES: AMC405327/\$20.00	MAINT FEE WAIVER (2) 2016 / POL (2) 2015	- n/a -	20.00
2	1.00	LOCATABLE MINERALS / MINING CLAIMS-NOT NEW-UNADJUD,ONE AUTH NO. ONLY / MINING CLAIM MONEY RECEIVED CASES: AMC405536/\$40.00		- n/a -	40.00
	Million and distribution of		TOTA	т.	\$60.00

POL'S RECEDI WITH DIFFE

TOTAL: \$60.00

		PAYMENT INFORMATION		
1	AMOUNT:	20.00	POSTMARKED:	08/10/2015
	TYPE:	CHECK	RECEIVED:	08/11/2015
	CHECK NO:	321		
	1	ALMAGLOBE GROUP INC 125 S KING ST JACKSON WY 83001 US		
2	AMOUNT:	40.00	POSTMARKED:	08/10/2015
	TYPE:	CHECK	RECEIVED:	08/11/2015
	CHECK NO:	322		
		ALMAGLOBE GROUP INC 125 S KING ST JACKSON WY 83001 US		

By Rom

REMARKS

DOCUMENTATION WAS RECEIVED FOR AMC405327 & AMC425083 FOR \$20. NO DOCUMENTATION RECEIVED FOR \$40 FOR AMC405536, AMC415227, AMC405331, & AMC405535 (AS NOTED ON THE MEMO LINE OF THE CHECK #322)

This receipt was generated by the automated BLM Collections and Billing System and is a paper representation of a portion of the official electronic record contained therein.



Brown, Pauline <paulinebrown@blm.gov>

Corrected 2016 Waiver for AMC405327 and AMC425083

1 message

Brown, Pauline <paulinebrown@blm.gov> To: almaglobe@gmail.com

Mon, Oct 5, 2015 at 3:19 PM

We need another corrected waiver for the above mentioned claims.

We received the first waiver on 8/11/15, but the form was expired and the person signing the waiver (Edith S.) did not specify on the waiver (next to her signature) what signing authority she had with both companies.

We received the second waiver on 8/28/15, on the most current form (expires: Oct 31, 2016), but the person signing the waiver (Edith S.) did not specify on the waiver (next to her signature) what signing authority she has with both companies listed.

Whoever filled out the waiver form wrote the wrong AMC number (AMC405083), for MEGANS GOLD, the correct number is **AMC425083**. The person failed to list both companies separately and they failed to give their signing authority after their signature.

You must send in a corrected waiver on a non-expired form again. Write the correct AMC numbers and list BOTH companies with their separate address in the left hand column of the waiver form. The person(s) signing the waiver on behalf of each company must state the signing authority they have with each company. We must have the original signatures and please do write at the very top left hand corner the words "Corrected Waiver for 2016".

Thank you kindly; If you have any questions please do call me.

PAULINE BROWN
LAND LAW EXAMINER
BUREAU OF LAND MANAGEMENT
ARIZONA STATE OFFICE
ONE NORTH CENTRAL AVE, STE 800
PHOENIX, AZ 85004-4427

OFFICE: (602) 417-9360 FAX: (602) 417-9490; 602-417-9452

paulinebrown@blm.gov

AlmaGlobe <almaglobe@gmail.coll

Tue, Oct 6, 2015 at 7:32 AM

Reply-To: almaglobe1@gmail.com

To: "Brown, Pauline" <paulinebrown@blm.gov>

HI dear Brown, Pauline.

I am sorry for these mistakes.

We had a nice conversation and I actually sent already still in August (at the end) corrected forms right away. I have the sneaking suspicion that you might not receive it, so I will send it again. (I even have the courier receipt somewhere).

Just for your information: Since we are Canadian citizens, we have to have a structure to own a US company: I and my daughter had to create a corporation in Canada. That can own a US corporation (Almaglobe Group INC) and that can own LLCs and one of them is Summit Exponential LLC. So I am the owner, the CEO and director. My daughter is the corporate secretary and director and owner as well.

We will send out the form again. And I also will scan it in for you again.

thanks: Edith Silverharbour

[Quoted text hidden]

Brown, Pauline <paulinebrown@blm.gov>

Tue, Oct 6, 2015 at 7:36 AM

To: almaglobe1@gmail.com

Thank you Edith,

It is very important that at all times you include your signing authority for the companies you sign for. If you have a POA you would have to include that as well. Please send it to my attention so that it will come directly to me. I will need to have the original signatures so a scanned copy will not be adequate.

[Quoted text hidden]

CBS Export Results Report

Include Resolved Records

Record Status

Search Criteria

Responsible Area (Errors Only)

User (U,X)

Programmer (P,X)

All (U,P,X)

Error Records (E/M/I)
Accepted Records (A/W)

Enter export Date (mm/dd/yyyy) ALL Serial Number match (optional)

Receipt Nr (optional) 3365248

"On Hold" Records (H)All Records (for s/n or receipt nr)

Export Nr (exclusive)

Exported, No Results From CBS

LR2000 User (defaults to login) ALL

New (not yet exported)

Query Query

Reset

User Guide

Printable Format (legal/landscape)

Resend'	Export No	rA/D	Serial Nr	MultCoo	le\$ Amou	nt Remark	Receipt N	rLR2000 User	#Msg	Resolved?	OK Stat1	Area	CBS Msg 1	Stat2	Area	Msg 2	CBS 392 II	392 \$ Am	Action Update Date Resend Rese
	5053680	A	AMC405327					RMATTSON		图	A		ACCPT				2192098		8/18/2015 8:31
酉	5053681	A	AMC425083	480	10.00	2015	3365248	RMATTSON	1		A		ACCPT				2192098	20.00	8/18/2015 8:31
a	5106069	A	AMC415227	480	10.00	2015	3365248	RMYERS	1	2	A		ACCPT		- 1		2192099	40.00	8/25/2015 17:46
8	5106070	A	AMC405331	480	10.00	2015	3365248	RMYERS	1	图,	A		ACCPT				2192099	40.00	8/25/2015 17:47
8	5106072	A	AMC405535	480	10.00	2015	3365248	RMYERS	1	13	A		ACCPT				2192099	40.00	8/25/2015 17:48
E	5106073	A	AMC405536	480	10.00	2015	3365248	RMYERS	1	57 2.1	A		ACCPT				2192099	40.00	8/25/2015 17:48

Order Detail

Close

Transaction ID3463307

Order TypeA

Order StatusP

Order Date08/12/2015

Login ID4268

Loginahouston

Customer ID

First Name

Middle Initial

Last Name

CompanySUMMIT EXPONENTIAL LLC

Assignor ID

First Name

Middle Initial

Last Name

Company

AR flag

Receipt ID3365248

Receive Date 08/12/2015

Reference Transaction

Last Updated By4268

Last Update Userahouston

Last Update Date8/12/15 13:51

Address1360A BLOOR STR

Address2

CityW TORONTO StateON Zip -

Phone647-925-1499 11:06A.

Historical Order Number

Order Items

0	ITranID	XferOl	OrderID	Login	OI-Date	Туре	Qty	UnitPrice	Total	BillNumber	BillLine B	IID	CostCtr	RcptOrg	WBSC
17.	333188		3463307	ahouston	08/12/2015	C	1.00	0.00	20.00				LLAZ931000	LLAZ931000	L
27.	333189		3463307	ahouston	08/12/2015	С	1.00	0.00	40.00				LLAZ931000	LLAZ931000	L
37.	343319	7333188	3463307	LR2KMCII	08/18/2015	T	1.00	0.00	-20.00				LLAZ931000	LLAZ931000	L
47	343320	7343319	3463307	LR2KMCII	08/18/2015	T	2.00	10.00	20.00				LLAZ950000	LLAZ931000	L
57	357127	7333189	3463307	LR2KMCII	08/25/2015	T	1.00	0.00	-40.00				LLAZ931000	LLAZ931000	L
67.	357128	7357127	3463307	LR2KMCII	08/25/2015	T	4.00	10.00	40.00				LLAZ950000	LLAZ931000	L

DEPARTMENT OF THE INTERIOR JREAU OF LAND MANAGEMEN MINING CLAIMS

Run Date/Time: 10/15/2015 11:30 AM

(LIVE) Serial Register Page

01 05-10-1872;017STAT0091;30USC26,28,34

Case Type 384101: LODE CLAIM Claim Name: MEGANS GOLD

Commodity:

Case Disposition: ACTIVE

Required Maintenance Fee: \$155.00

Total Acres 20.000 Serial Number AMC425083 Lead File Number AMC425083

Page 1 of

Name & Address

SUMMIT EXPONENTIAL LLC

3806 BLOOR ST W UNIT 1

TORONTO, ON M9B 6-C2

Int Rel
CLAIMANT

Mer	Twp	Rng	Sec	Quadrant	District/Field Office	County	
14	0050N	0120	W 011	SW	LAKE HAVASU FO	LA PAZ	

ATION DATE DRDATION NOTICE RECD		
ORDATION NOTICE RECD	1	
	1	2891758
L MINER CERT FILED	2016	
OF ASSMT FILED	2015	3365248
L MINER CERT FILED	2015	
TION YEAR / MAINTENANCE	2014;\$140	2891758
O OF ASSMT FILED	2014	3074319
URE ACTION SUSPENSE	WVR-SIGNOR TITLE	
STATUS CHECKED		
OF INTEREST FILED	KAROLYI STEVE	2899922
ADV IN LEAD FILE	AMC425083-AMC425084;	
0	F INTEREST FILED	F INTEREST FILED KAROLYI STEVE

Line Nr Remarks

DEPARTMENT OF THE INTERIOR JREAU OF LAND MANAGEMEN MINING CLAIMS

Run Date/Time: 10/15/2015 11:31 AM

(LIVE) Serial Register Page

01 10-21-1976;090STAT0090;43USC1744 Case Type 384201: PLACER CLAIM

Claim Name: BOOT JACK GOLD

Commodity:

Case Disposition: ACTIVE

Required Maintenance Fee: \$310.00

Total Acres 40.000

Serial Number AMC405327 **Lead File Number** AMC405325

Page 1 of

Int Rel

CLAIMANT

Name & Address

ALMAGLOBE GROUP INC

3806A BLOOR ST W

TORONTO, ON M9B 6-C2

Mer Twp Rng Sec	Quadrant	District/Field Office	County	
14 0050N 0120W 011	SW	LAKE HAVASU FO	LA PAZ	

Act Date	 Code	Action	Action Remarks	Receipt Number
12/02/2010	403	LOCATION DATE		
02/02/2011	395	RECORDATION NOTICE RECD	1	2286596
08/11/2015	483	SMALL MINER CERT FILED	2016	
08/11/2015	480	EVID OF ASSMT FILED	2015	3365248
08/20/2014	483	SMALL MINER CERT FILED	2015	
08/20/2014	480	EVID OF ASSMT FILED	2014	3107975
08/22/2013	483	SMALL MINER CERT FILED	2014	
08/31/2012	682	MAINTENANCE FEE/\$140	2013;\$280	2647313
12/30/2013	480	EVID OF ASSMT FILED	2013	2940910
08/14/2013	481	NOTICE OF INTENT TO HOLD	2013	2855612
09/01/2011	682	MAINTENANCE FEE/\$140	2012	2424121
02/02/2011	484	LOCATION YEAR / MAINTENANCE	2011	2286596
08/28/2015	247	FUTURE ACTION SUSPENSE	WVR-SIGNOR TITLE	
03/26/2015	396	TRF OF INTEREST FILED	WORLD INDUSTRIES INC	3259186
02/04/2015	379	REFUND AUTHORIZED	\$10; OVERPAYMENT	2855612
11/06/2014	379	REFUND AUTHORIZED	\$10;OVERPAYMENT	2855612
07/25/2013	396	TRF OF INTEREST FILED	DETERS TINA	2840025
07/25/2013	396	TRF OF INTEREST FILED	DETERS SHAWN	2840025
02/14/2013	396	TRF OF INTEREST FILED	KAROLYI STEVE	2739631
02/14/2013	396	TRF OF INTEREST FILED	MOORE KENNETH	2739631
05/11/2011	669	LAND STATUS CHECKED		
02/02/2011	501	ACCT ADV IN LEAD FILE	AMC405325-MC405339;	

Line Nr Remarks

EDITH SILVERHARBOUR 3806A BLOOK STRU TORONTO, ONLMARIOR DIFFISE M9B6C2 2015 OCT 22 P 2: 59 CANADA THOEN X ARIZONA





DEPARTMENT OF BUREAU OF LAND MANAGEMENT

ONE NORTH CENTRAL AVE

SUITE 800

PHOENIX, AZ 85004-4427


750 հորկարկարարարարարար

Authorized Date 10/05/2015

Instructions to Accounts AZ BLM REFUND \$155.00 TO PAUL KIEFER FOR CLAIM CLOSED ON AMC425084 RECEIPT #3389344. IR

Login ID6771 Entry Date10/05/2015 Total Amount\$155.00 Fe 3...3830-5 (June 2014)

UNITED STATES DEPARTMENT OF THE INTERIC BUREAU OF LAND MANAGEMENT



MAINTENANCE FEE PAYMENT FORM FOR LODE CLAIMS, MILL SITES, AND TUNNEL SITES

Remitter Name: Paul & Kiefer Mailing Address: 218 South Allen Ave City, State, Zip: Republic, MO 65738	
Check here if this is a change of address.	FOR COUNTY RECORDER'S USE
	No. of claims/sites \ x \$155 per claim/site Total due BLM \$ \55,00

- 1. The maintenance fee may be paid by cash, check, money order, Bureau of Land Management (BLM) Declining Deposit Account, or credit card (VISA, American Express, Discover, or MasterCard). Payments must be remitted to the BLM State Office where your claim or site is recorded and received on or before September 1. If the payment is mailed, the envelope must be postmarked by a bona fide delivery service on or before September 1 and received at the proper BLM State Office within 15 calendar days after the due date. Payments may also be made by telephone using a credit card. A complete listing of BLM State Offices with their addresses and phone numbers can be found at http://www.blm.gov.
- 2. The maintenance fee for the following claim(s)/site(s) applies to the assessment year 2015.

CLAIM/SITE NAME	BLM SERIAL NO.
Gold Treasure #4	AMC# 425084
	PH 2015
	HOENI.
	X AR THE
	1ZCN A
	D 5

Use a separate sheet for additional claim/site names, serial numbers, and claimant names and addresses.

RECEIPT #3389344

INSTRUCTIONS

- 1. This is an optional form that may be used to satisfy the requirements for the Bureau of Land Management (BLM) under the provisions of 43 U.S.C. §1744 and 30 U.S.C. §28f and the regulations thereunder (43 CFR part 3834). Since local and State laws may vary, you should contact your local and State agencies where the claims are located to ensure all applicable laws and requirements are satisfied.
- 2. This form should be used to pay the maintenance fee for lode mining claims, mill sites, and tunnel sites only. To pay the maintenance fee for placer mining claims, use Form 3830-5a.
- 3. Complete the section for the number of claims and the amount being remitted to the BLM.
- 4. Enter the year in paragraph 2 for the applicable assessment year.
- 5. List all mining claim or site names and the BLM serial number associated to the claim or site, if the BLM has notified you what the serial number is. Every attempt should be made to include the current BLM serial number for each claim or site listed.
- 6. The name and current mailing addresses of the person paying the maintenance fee(s) should be listed at the top of the form. If this is a change of address for a claimant, that should also be noted.
- 7. If needed, an additional sheet can be used to continue listing claim and site names and BLM serial numbers, or the name and current mailing address of additional claimants.
- 8. If paying by credit card, you must complete the following credit card information on page 3: (a) exact name on the face of the credit card; (b) amount paid; (c) type of card; (d) credit card number; (e) expiration date of the card; and (f) telephone number. You must also sign on page 3 to show authorization to charge the credit card.

NOTICES

THE PRIVACY ACT and 43 CFR 2.48(d) require that you be furnished with the following information in connection with the information requested by this form.

AUTHORITY: 30 U.S.C. 28f and 43 CFR part 3834 permit collection of the information requested by this form. **PRINCIPAL PURPOSE:** The BLM will use the information you provide to record the annual maintenance fee payment for the claims and sites listed and to verify that payment has been made in accordance with 30 U.S.C. 28f and 43 CFR part 3834.

ROUTINE USES: The BLM will only disclose this information in accordance with the provisions at 43 CFR 2.56(b) and (c).

EFFECT OF NOT PROVIDING INFORMATION: Disclosure of the requested information is required by 30 U.S.C. 28f and 43 CFR part 3834 for claimants paying the annual maintenance fee. The use of this specific form when paying the maintenance fee is optional. However, when paying the maintenance fee, it is the requested information on this form that is required to be submitted along with the fee. Failure to submit all the required information will delay the BLM's processing of the information and may preclude the BLM's acceptance of the maintenance fee payment, which may result in forfeiture of the mining claim(s) or site(s) by the claimant.

BLM A SEP - 4 P 2: 43

DIS SEP - 4 P 2: 43

Paul & Kiefer 218 South Allen Ale Republic, mo 65738

KANSAS CITY 640 29 AUG 2015 PN 6 L

RECEIVED RECEIVED

15 SEP -4 P 2: 43

PHOENIX. ARIBONAPHOENIX. ARIZORA, State Director De borah Rawhouser, Associate State Director One North Central Aue, Suite 800 Phoenix Az, 85004 - 4427

EECC4442700

Paul & Kiefer 218 Sawh Allen Ale Republic, mo 65738

KANSAS CITY 640

29 ALIG 2015 PM 6 L



RECEIVED RECEIVED

15 SEP -4 P 2: 43

PHOENIX. ARIZONAPHOENIX. ARIZONAP, State Director

De borah Rawhouser, Associate State Director

One North Central Aue, Suite 800

Phoenix Az, 85004 - 4427

85004442700

United States Department of the Interior Bureau of Land Management

Receipt

LANDS/RECREATION & PLANNING ONE N CENTRAL AVE PHOENIX, AZ 85004 -2203 Phone: 602-417-9200

No:

3389344

Transaction #: 3487736

Date of Transaction: 09/09/2015

CUSTOMER:

PAUL KIEFER

218 S ALLEN AVE

REPUBLIC,MO 65738-2098 US

LINE #	QTY	DESCRIPTION	REMARKS	UNIT PRICE	TOTAL
1	1.00	LOCATABLE MINERALS / MINING CLAIMS- NOT NEW-UNADJUD,ONE AUTH NO. ONLY / MINING CLAIM MONEY RECEIVED CASES: AMC425084/\$155.00	MAINT FEE	- n/a -	155.00
			TOTA	AL:	\$155.00

	PAYMENT INFORMATION							
1	AMOUNT:	155.00	POSTMARKED:	08/29/2015				
1 * * 1	TYPE:	CHECK	RECEIVED:	09/08/2015				
	CHECK NO:	206145182672						
	NAME:	KIEFER, PAUL E						
	Market and the second	218 S ALLEN AVE						
		REPUBLIC MO 65738-2098 US						

REMARKS	

This receipt was generated by the automated BLM Collections and Billing System and is a paper representation of a portion of the official electronic record contained therein.

ON WASON

Run Date: • 10/05/15

DEPARTMENT OF THE INTERICE. BUREAU OF LAND MANAGEME! MINING CLAIMS

Run Time: 02:00 PM

MC Customer Information - With Serial No. and Last Assessment Code **CLOSED CLAIMS**

Page 1 of 1

Admin State:

AZ

Geo State:

AZ

KIEFER PAUL

218 S ALLEN AVE

REPUBLIC, MO 65738-2098

CUSTOMER ID: 2354849

Serial No.	Claim Name/Number	Last Assmt Code	Last Assmt YR	Disposition
AMC425045	GOLDEN EAGLE #1	483	2015	CLOSED
AMC425084	GOLD TREASURE #4	483	2015	CLOSED
	_			

Number of CLOSED cases: 2

BHREAU OF LAND MANAGEMENT MINING CLAIMS MC Customer Information

Run Date: 10/05/2015 02:01 PM

Page: 1

Total Rows Returned: 2

ΑZ

Limiting Criteria:

System Id = MC

Admin State = AZ

Geo State = AZ

Case Disp Txt = ACTIVE, CLOSED, PENDING

Geost County Cd =

Admst Dist FO Cd =

Cust Nm begins with KIEFER PAUL

District Txt =

FO Txt =

County Txt =

Adm Agency =

Adm Agency Txt =

Mer Twp Rng =

Mtrs =

Casetype =

NO WARRANTY IS MADE BY BLM FOR USE OF THE DATA FOR PURPOSES NOT INTENDED BY BLM Authorized Date 09/14/2015

Instructions to Accounts AZ BLM REFUND \$155.00 TO PAUL KIEFER FOR FAILED PAYMENT ON AMC425084 RECEIPT #3389344. IR

Login ID6771 Entry Date09/14/2015 Total Amount\$155.00

NOTE TO FILE:

November 12, 2015

Sir,

Our records show that you submitted a 2016 maintenance fee payment for AMC425084, on 9/8/2015 {Receipt #3389344}, however the claim is closed.

A final decision was issued on February 26, 2015, for failure to file a 2014 NOI. And a refund of receipt #3389344 was authorized on 10/05/2015.

Please do not continue to send payments or such documents in on this closed claim.

Regards,

Paul

PAULINE BROWN

LAND LAW EXAMINER **BUREAU OF LAND MANAGEMENT** ARIZONA STATE OFFICE ONE NORTH CENTRAL AVE, STE 800 PHOENIX, AZ 85004-4427 OFFICE: (602) 417-9360

FAX: (602) 417-9490; 602-417-9452

paulinebrown@blm.gov

Form 3830-2 (October 2013)



FORM APPROVED OMB NO. 1004-0114 Expires: October 31, 2016

MAINTENANCE FEE WAIVER CERTIFICATION SEE INSTRUCTIONS ON PAGE 2

This small miner waiver is filed for the assessment year beginning on September 1, 2019 and ending on September 1, 2015.

2. The undersigned and all related parties owned ten or fewer mining claims, mill, or tunnel sites located and maintained on Federal lands in the United States of America on September 1, 2014

The undersigned have performed the assessment work required by law for each mining claim listed prior to filing this waiver and understand that by filing this form, the undersigned must file an affidavit of assessment work with the Bureau of Land Management (BLM) by the December 30th following the filing of this waiver.

The undersigned understand that if the assessment work obligation has not yet come due under 30 U.S.C. 28 (for those claims in their first assessment year only), a notice of intent to hold reciting this condition must be recorded by the December 30th following the filing of this waiver.

The undersigned understand that mill and tunnel sites may also be listed on this waiver and be waived from payment of the maintenance fee, and that a notice of intent to hold for these sites is required to be filed with the BLM by the December 30th following the filing of this waiver.

The undersigned understand and acknowledge that pursuant to 43 U.S.C. 1212 and 18 U.S.C. 1001, the filing or recording of a false, fictitious, or fraudulent document with the BLM may result in a fine of up to \$250,000, a prison term not to exceed five years, or both.

7. The mining claims, mill or tunnel sites for which this waiver from payment of the	e maintenance fees is requested are:		
CLAIM OR SITE NAME	BLM RECORI	DATION SERIA	L NUMBER
1. Gold Treasure #4	PAMC # 4	25084	
2. Golden Engle #1	Amc #4		
3.			
4.			
5.			¥-
6.		PH PH	<u>-</u>
7.		OEN!	A
8.		× 8	REC
9.		- 00 A	国
10.		ZUN AUG 18 P 2:0 PHOENIX, ARIZONA	E CO
The owner(s) (claimants) of the above mining claims and sites are:		9 %	17
Paul & Kiefer	Yaul E. Kiefer	2: 08 ONA	FICE
(Owner's Name - Please Print)	(Owner's S	ignature)	15736
218 South Allen Ave (Owner's Mailing Address)	Republic	(State)	(Zip Code)
(Owner's Mailing Address)	(City)	(State)	(Zip Code)
Melody A. Kiefer	Melody A Krofe (Owner's S)	1	
(Owner's Name - Please Print)	(Owner's S	,	10700
218 South Allen Ave		mo	68738
(Owner's Mailing Address)	(City)	(State)	(Zip Code)
(Owner's Name - Please Print)	(Owner's S	ignature)	
(Owner's Mailing Address)	(City)	(State)	(Zip Code)
(Owner's Name - Please Print)	(Owner's S	ignature)	
(Owner's Mailing Address)	(City)	(State)	(Zip Code)
(Continued on page 2)	2017		NW 12

(Owner's Name - Please Print)	(Owne	er's Signature)	
(Owner's Mailing Address)	(City)	(State)	(Zip Code)
(Owner's Name - Please Print)	(Owne	er's Signature)	
(Owner's Mailing Address)	(City)	(State)	(Zip Code)
(Owner's Name - Please Print)	(Owne	er's Signature)	
(Owner's Mailing Address)	(City)	(State)	(Zip Code)
(Owner's Name - Please Print)	(Owne	er's Signature)	
(Owner's Mailing Address)	(City)	(State)	(Zip Code)
INSTR This certification is made under the provisions of 43 U.S.C. § 1744 and 30 The claimant(s) must fill in the dates in paragraph 1 for the beginning and The claimant(s) must fill in the date in paragraph 2 for the beginning of the All claim and site names and BLM serial numbers must be listed for the m All owners of the mining claims, mill sites, and tunnel sites and their address with the claimants or their designated a agent, signed by all of the claimants with proper address given, must be su This form must be filed no later than September 1st for the upcoming asse recorded, or the waiver cannot be granted by the BLM. (Example: To obta you must qualify for and file for a waiver no later than September 1, 2011, For all mining claims which require assessment work, you must record an filing of this waiver. For all other mining claims or sites waived, you must following the filing of this waiver. Mill and tunnel sites may also be listed on this waiver and be waived from required to be filed by the December 30th following the filing of this waiver	ending of the assessment year for which the assessment year for which this waiver thining claims, mill sites, and tunnel sites esses must be given. gent, in original form. If an agent is desubmitted with this waiver. ssment year in the BLM State Office which a waiver for the assessment year 201 in the proper BLM State Office.) affidavit of labor on or before the Decerecord a notice of intent to hold on or be payment of the maintenance fee. A not	th this waiver is sought is sought. It is sought. It is for which the waiver is sought. It is for which the waiver is sought. It	is sought. Signation of Services are ptember 1, 201 y following the oth immediatel

FOR OFFICIAL USE ONLY

NOTICES

The Privacy Act and 43 CFR 2.48(d) require that you be furnished the following information in connection with the information requested by this form.

AUTHORITY: 30 U.S.C. 28f and 43 CFR part 3835 permit collection of the information requested by this form.

PRINCIPAL PURPOSE: The BLM will use the information you provide to verify that the owner(s) (claimants(s)) of a mining claim has/have complied with 30 U.S.C. 28f and 43 CFR part 3835 and is/are entitled to perform assessment work in lieu of paying the maintenance fee for the mining claims listed on this form.

ROUTINE USES: The BLM will only disclose this information in accordance with the provisions at 43 CFR 2.56(b) and (c). EFFECT OF NOT PROVIDING INFORMATION: Disclosure of the requested information is required by 30 U.S.C. 28f and 43 CFR part 3835 for those claimants qualified to request the small miner waiver allowed. Failure to submit all the requested information or to complete this form will delay the BLM's processing of the form and may preclude the BLM's acceptance of the maintenance fee waiver request, which may result in forfeiture of the mining claim or site by the claimant.

The Paperwork Reduction Act requires us to inform you that:

The BLM collects this information to determine whether or not you are qualified for waiver of maintenance fees. Submission of the requested information is necessary to obtain or retain a benefit.

You do not have to respond to this or any other Federal agency-sponsored information collection unless it displays a currently valid OMB control number.

BURDEN HOURS STATEMENT: Public reporting burden for this form is estimated to average 20 minutes per response, including the time for reviewing instructions, gathering and maintaining data, and completing and reviewing the form. You may submit comments regarding the burden estimate or any other aspect of this form to: U.S. Department of the Interior, Bureau of Land Management (1004-0114), Bureau Information Collection Clearance Officer (WO-630), Mail Stop 401 LS, 1849 C St., N.W., Washington, D.C. 20240.

BLM AZ STATE OFFICE

2011 AUG 18 P 2: 08

PHOENIX. ARIZONA



Paul E Kile fer Melody A Kile fer 218 South Allen Ave Republic, mo 65738

SPRINGFIELD MO 658 15 AUG 2014 FM 2 L



BLM AZ STATE OFFICE

2014 AUG 18 P 2: 08

PHOENIX, ARIZONA

U.S. Department of the Interior
Bureau of Land Management
Actiona State Office
One North Central Avenue, Suite #800
Phoenix, Arizona 85004-4427

e5004442700

<u>Որժուդիլիոր Միրի իրաննույն Երերի իրի այլինի</u>

Form 3830-2 (October 2013)

UNITED STATES DEPARTMENT OF THE INTERIOR

BUREAU OF LAND MANAGEMENT

FORM APPROVED OMB NO. 1004-0114

Expires: October 31, 2016

MAINTENANCE FEE WAIVER CERTIFICATION SEE INSTRUCTIONS ON PAGE 2

This small miner waiver is filed for the assessment year beginning on September 1, H and ending on September 1, The undersigned and all related parties owned ten or fewer mining claims, mill, or tunnel sites located and maintained on Federal lands in the United States of America on September 1, 2014

The undersigned have performed the assessment work required by law for each mining claim listed prior to filing this waiver and understand that by filing this form, the undersigned must file an affidavit of assessment work with the Bureau of Land Management (BLM) by the December 30th following the filing of this waiver.

The undersigned understand that if the assessment work obligation has not yet come due under 30 U.S.C. 28 (for those claims in their first assessment year only), a notice of intent to hold reciting this condition must be recorded by the December 30th following the filing of this waiver.

The undersigned understand that mill and tunnel sites may also be listed on this waiver and be waived from payment of the maintenance fee, and that a notice of intent to hold for these sites is required to be filed with the BLM by the December 30th following the filing of this waiver.

The undersigned understand and acknowledge that pursuant to 43 U.S.C. 1212 and 18 U.S.C. 1001, the filing or recording of a false, fictitious, or fraudulent document with the BLM may result in a fine of up to \$250,000, a prison term not to exceed five years, or both.

CLAIM OR SITE NAME	BLM RECORDATION SERIAL NUMBER			UMBER	
IMEGANS GOLD	46	\$508	3/		
2.		4			
3.					
4.					
5.					
6.					
7.					
8.					
9.		,			
The owner(s) (claimants) of the above mining claims and sites are: 5348 VEG C TO THE					
SUMMIT EX PONENT (PL LLC (Owner's Name - Please Print)	CICTE				EMBER ————————————————————————————————————
(Owner's Name - Please Print) 1AILING ADDLESS: 3806A BLOOK STRU RE FORONTO (Owner's Mailing Address)	61STE 48 V6 (City) EV-A-D	(Owner's Sign (CED F) (EGAS	DR (State)	T'S LAS	
(Owner's Name - Please Print) AALLING ADDLESS: 3806A BLOOK STRW RE FORONTO (Owner's Mailing Address) (Owner's Name - Please Print)	(City)	(Owner's Signs (CED) H (CED) H (CEGAS) (P)	DR (State)	LAS	ADDRES VEG I
(Owner's Name - Please Print) AALLING ADDRESS: 3806A BLOOK STRW RE FORONTO (Owner's Mailing Address) (Owner's Name - Please Print)	<u>H 8 V €</u> (City) - V - A - D	(Owner's Signs (CED) H (CED) H (CEGAS) (P)	(State) (State) (State)	LAS	DDRUS VEG I Zip Code)
(Owner's Name - Please Print) (Owner's Mailing Address) (Owner's Mailing Address) (Owner's Mailing Address) (Owner's Mailing Address) (Owner's Name - Please Print)	<u>H 8 V €</u> (City) - V - A - D	(Owner's Signa (Owner's Signa (Owner's Signa	(State) (State) (State)	2014 JUL 19 A 9	Zip Code)
(Owner's Name - Please Print) (Owner's Mailing Address) (Owner's Mailing Address) (Owner's Mailing Address) (Owner's Mailing Address) (Owner's Name - Please Print)	(City) (City) (City)	(Owner's Signa (Owner's Signa (Owner's Signa	(State) (State) (State)	2014 JUL 19 A 9	Zip Code)

SE DE DE TE	UMP DITI 806 DRO Che	H SILVER A BLOC NTO, ON H ck here is this H	DOCUMENTIAL LLCY 2HARBOUR RESTR W L MSB 6CZ, CA is a change of address. 177.6170 E (PGM AIL, CO)	ANADA		A	M C T	12500
1. 2. 3. Cit State ig U.: co	State of I (Name Reside ty	of Arizona, Counce) SUMMITE e at (Address) I ESS: SSM AS VEG Vzip 891 years of age, a coording to the	Inty of LA PAZ EXPONENTIAL CEG (STERED AGE RES County C	ss: LLC ENT'S LARC epose and say that I amforth in this affidavit, substitution and belief.	pject to the pro ents with the U	visions and	ates, m	TATE OF FICE ore than ies of 18
5.	That I a	am personally	acquainted with the mining	claim(s). The work and	improvements	s were mad	e by an	d at the
ex	pense	of the owner(s)	of said claim(s). Said cont (optional) Mining District;	iguous group of claims,	listed on this	document, ounty, Arizo	are situ	ated in the
	Line No.	AMC NUMBER	CLAIM/SITE NAME	COUNTY RECORDE DATA (If available)	ER TV	VP RI	NG	SEC
	1	425083	MEGANS GOLD	LAPAZ	5	NIZ	W	11
	2							
	3							
	4							
	_							

Form: MCF108 Revised Jan. 2006 Page 1 of 2



	· · · · · · · · · · · · · · · · · · ·	1
	BLM Date Stamp ARIZON	RECEIVED RECEIVED RECEIVED RECEIVED
7	NA NA	8 - F
8		
9		
10		
7. That the following persons were employed to perf EDITH SILVERHARBOUR, MEG EXPONENTIAL LLC + OR 8. That the work and improvements performed were ARE CUANSE, MAINTAIN SURFACE WORKS + IMP	GAN SILVERHARBOUR/SUN JE HIRED FRIEND / 5	MATIEXPONENTIA 148 YESOS RELY YESOS BU SPONENTIAL
AND WILL GO THERE IN 9. Dated: Signature:	ZOIS AS WELL. LAS ! II	***
July 1, 20 (4)	on Ci col Carlinous	
Jung 7 2014. Course	ry Public, this	14
SUBSCRIBED AND SWORN TO before me, a Nota	anaki Jeyaraam,	14
SUBSCRIBED AND SWORN TO before me, a Nota By:	anaki Jeyaraam, ommissioner, etc., al Municipality of Peel,	14
SUBSCRIBED AND SWORN TO before me, a Nota By:	anaki Jeyaraam, ommissioner, etc.,	14

Form: MCF108 Revised Jan. 2006 Page 2 of 2

This form is available from the Arizona Department of Mines & Mineral Resources and may be reproduced.

ATTN: BLM

To whom it may concern

HI,

This is a cover letter for the attachment we send you.

We file here the AFFIDAVIT OF PERFORMANCE OF ANNUAL WORK.

It is signed in front of a notary public by:

Summit Exponential LLC, (Edith Silverharbour, managing member), whose official address is:

5348 Vegas Dr, Las Vegas, NV 89108 (CHANGED)

and its mailing address is (We would like to ask you to send the filed documentation back):

3806A BLOOR STR W TORONTO, ON M9B 6C2 CANADA.

We stayed in Arizona from May 30th to until June 7, 2014 and performed maintenance work in the mines.

Thank you for everything!

Edik Silverkanton

July 6, 2014.

Best regards:

Edith Silverharbour MANAGING MEMBER

Almaglobe Group Inc.

3806A Bloor Str W Toronto,

ON M9B 6C2 Canada.

almaglobe@gmail.com

1647-477-6170

SUMMIT EXPONENTIAL 5348 VEGAS DRIVE LAS VEGAS, NV 89108

DEPARTMENT OF THE INTERIOP UREAU OF LAND MANAGEMEN MINING CLAIMS

(MASS) Serial Register Page

RunDate/Time:07/10/14 11:24 AM

01 05-10-1872;017STAT0091;30USC26,28,34

Case Type 384101: LODE CLAIM

Commodity:

Claim Name: MEGANS GOLD Case Disposition: ACTIVE

Required Maintenance Fee: \$155.00

Total Acres 20.000 Serial Number

AMC425083

Lead File Number

Page: 2 of 2

AMC425083

.

Name & Address

SUMMIT EXPONENTIAL LLC

442 COURT ST

ELKO, NV 89801-3528

Int Rel

County/State

District

LA PAZ County, AZ

COLORADO RIVER DO

Mer Twp Rng Sec

Subdivision

14 0050N 0120W 011 SW

Act Date	Code	Action Text	Action Remarks	Receipt Number
09/02/2013	403	LOCATION DATE		
09/30/2013	395	RECORDATION NOTICE RECD	1	2891758
09/30/2013	484	LOCATION YEAR / MAINTENAN	2014;\$140	2891758
04/23/2014	669	LAND STATUS CHECKED		
10/29/2013	396	TRF OF INTEREST FILED	KAROLYI STEVE	2899922
09/30/2013	501	ACCT ADV IN LEAD FILE	AMC425083-AMC425084;	
Line Nr	Remarks			

NO WARRANTY IS MADE BY BLM FOR USE OF THE DATA FOR PURPOSES NOT INTENDED BY BLM

Insérez la lettre de transport aérien ici

BILL THIRD PARTY

BUREAU OF LAND MANAGEMENT ONE NORTH CENTRAL AVE SUITE 800

PHOENIX AZ 85004 16022542403 REF: 100847/G980244315 PD: DEPT:

TRK# 7705 3265 5155

NC ZSYA

waybill here

(CS) \$22@ED4FF220

10:30A

INTL PRIORITY

85004 AZ-US PHX

Très urge Extreme



What weight limit for the FedEx Envelope rate?

edEx^{we}? la lettre de ŝi le iqué.

727504 IND 07/09 513G2/ED4F/AA44

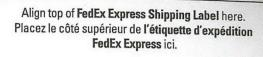
Page 1 of 1

n ce qui e ou par rtains onsultez ort aérien

nes pèces ou les

aison ale du

t être aire afin ormales. \$CAN que les



Enveloppe

For FedEx Express[®] Shipments Only Pour les envois FedEx-Express[®] seulement



PHOENIX. ARIZONA

91 . 4 6- 701 HIOZ

RECEIVED PLANE OFFICE

United States Department of the Interior Bureau of Land Management

Receipt

LANDS/RECREATION & PLANNING ONE N CENTRAL AVE PHOENIX, AZ 85004 -2203 Phone: 602-417-9200

No:

3074319

Transaction #: 3165477

Date of Transaction: 07/10/2014

CUSTOMER:

SUMMIT EXPONENTIAL LLC

442 COURT ST

ELKO,NV 89801-3528 US

LINE #	QTY	DESCRIPTION	REMARKS	UNIT PRICE	TOTAL	
1	1.00	, and the same of	POL 2014/1 WAV	- n/a -	10.00	
	TOTAL:					

PAYMENT INFORMATION							
1	AMOUNT:	10.00	POSTMARKED:	07/07/2014			
*	TYPE:	CHECK	RECEIVED:	07/09/2014			
	CHECK NO:	230					
	NAME:	ALMAGLOBE GROUP INC 125 S KING ST JACKSON WY 83001 US					

REMARKS	

This receipt was generated by the automated BLM Collections and Billing System and is a paper representation of a portion of the official electronic record contained therein.

NOTICE!!

These documents have been scanned! Do not place un-scanned documents beneath this notice! Do not remove this notice from this file!

> GPO Jacket No. 560-102 Print Order 61540 Rise Business Services, LLC Job=AZ15 5/10/2019



Box Number = AZ15037



Claim Begin-End: AMC425083-AMC425084

6 Location Notices-Amendments and Supporting Documents



DEPARTMENT OF THE INTERIOP BUREAU OF LAND MANAGEMEN MINING CLAIMS

Run Date/Time: 02/11/2015 08:20 AM

(LIVE) Serial Register Page

01 10-21-1976;090STAT0090;43USC1744 Case Type 384201: PLACER CLAIM

Claim Name: GOLD TREASURE #4

Quadrant

Commodity:

Name & Address

Mer Twp Rng Sec

Case Disposition: ACTIVE

Required Maintenance Fee: \$310.00

Total Acres 40.000

Serial Number AMC425084 **Lead File Number** AMC425083

Page 33 of 41

REPUBLIC, MO 65738-2098 REPUBLIC, MO 65738-2098 KIEFER MELODY ANN 218 S ALLEN AVE CLAIMANT 218 S ALLEN AVE CLAIMANT KIEFER PAUL

District/Field Office County

Int Rel

HASSAYAMPA FO LA PAZ 14 0050N 0110W 029 SE

Act Date	Code	Action	Action Remarks	Receipt Number
09/25/2013	403	LOCATION DATE	16	
09/30/2013	395	RECORDATION NOTICE RECD	1 NOY WE	2891758
08/18/2014	483	SMALL MINER CERT FILED	2015	
09/30/2013	484	LOCATION YEAR / MAINTENANCE	2014;\$140	2891758
			510 ²	
04/23/2014	669	LAND STATUS CHECKED	4	
0/29/2013	396	TRF OF INTEREST FILED	DETERS TINA	2899922
0/29/2013	396	TRF OF INTEREST FILED	KAROLYI STEVE	2899922
9/30/2013	501	ACCT ADV IN LEAD FILE	AMC425083-AMC425084;	
09/30/2013	685	ADDL MAINTENANCE FEE	2014;\$140	2891758
ine Nr Rema	rks			

DEPARTMENT OF THE INTERIO ■UREAU OF LAND MANAGEMEN

MINING CLAIMS

Run Date/Time: 10/30/2013 02:25 PM

Case Type 384201: PLACER CLAIM

Claim Name: GOLD TREASURE #4

01 10-21-1976;090STAT0090;43USC1744

(LIVE) Serial Register Page

Total Acres 40.000

Serial Number AMC425084 Lead File Number AMC425083

Page 1 of 1

Commodity:

Name & Address

Case Disposition: ACTIVE

Required Maintenance Fee:

\$280.00

Int Rel

DETERS TINA PO BOX 74353 PHOENIX, AZ 85087-1006 CLAIMANT PO BOX 74353 PHOENIX, AZ 85087-1006 CLAIMANT KAROLYI STEVE

Quadrant District/Field Office County Mer Twp Rng Sec 14 0050N 0110W 029 HASSAYAMPA FO LA PAZ SE

Action Remarks Receipt Number Act Date Code Action LOCATION DATE 403 09/25/2013 2891758 09/30/2013 395 RECORDATION NOTICE RECD 484 LOCATION YEAR / MAINTENANC 2014;\$140 2891758 09/30/2013 501 ACCT ADV IN LEAD FILE AMC425083-AMC425084; 09/30/2013 685 ADDL/CURABLE MAINT FEE 2014;\$140 2891758 09/30/2013

Line Nr Remarks

DEPARTMENT OF THE INTERIOR **■UREAU OF LAND MANAGEME** MINING CLAIMS

Run Date/Time: 10/30/2013 02:21 PM

(LIVE) Serial Register Page

01 05-10-1872;017STAT0091;30USC26,28,34

Case Type 384101: LODE CLAIM Claim Name: MEGANS GOLD

Commodity:

Case Disposition: ACTIVE

Required Maintenance Fee:

Total Acres 20.000 **Serial Number** AMC425083 **Lead File Number** AMC425083

Page 1 of 1

Int Rel

Name & Address KAROLYI STEVE PO BOX 74353

PHOENIX, AZ 85087-1006

CLAIMANT

Mer :	Twp	Rng	Sec	Quadrant	District/Field Office	County
14 0	0050N	0120	W 011	SW	LAKE HAVASU FO	LA PAZ

Act Date	Code	Action	Action Remarks	Receipt Number
09/02/2013	403	LOCATION DATE		
09/30/2013	395	RECORDATION NOTICE RECD	1	2891758
09/30/2013	484	LOCATION YEAR / MAINTENANC	2014;\$140	2891758
09/30/2013	392	MONIES RECEIVED	\$140.00;1	2891758
09/30/2013	501	ACCT ADV IN LEAD FILE	AMC425083-AMC425084;	
Line Nr Rema	rka			

MININ CLAIM STATUS REPORT

	IN STATUS REPORT
DATA ENTERED	MTP Checked by
	GEO Checked by
LEAD SERIAL NUMBER AMC 425083	thru AMC 43084
# OF CLAIMS & TYPE	CHARGES
#LODE	Location Fee @ $$34 = $
# PLACER	Processing Fee @ \$15 = \$70,
# ASSOCIATION PLACER	Maintenance Fee @ \$140 =\$ 280 .
# MILL SITE	Overage (+) \$ 140.
# TUNNEL SITE	Shortage (-) \$
	Other Fees \$
TOTAL CLAIM ACREAGE?	TOTAL \$ 5/8, =
# OF LOCATORS? DOCUMENTS RECEIVED VIA - Wail [X]	ale as mail.
DOCUMENTS RECEIVED VIA	TIMELY FILED?
Over-the-Counter Mail [X]	Yes No []
LEGAL DESCRIPTION - T 574 R / 2	SEC
T 514 R //	W SEC 29
T R	SEC
	SEC
BLM [] FOREST SERVICE []	SUBJ TO PL 359: Yes [] No []
WILDERNESS AREA: No [] Yes []	
SPLIT ESTATE - N/A [] SX [] PX [] SRH	
Proper Notice Filed if Located on SHRA	
RECONVEYED MINERALS ON BLM LANDS REQUIRE Open to Entry on:	
OTHER []	OID [] PVT MINERALS [] WITHDRAWN LANDS []
Claimant acknowledges that portions of the follow	wing claims(s) site(s) may be void or voidable.
Printed Name of Claimant	Signature of Claimant
****** FINAL A	DJUDICATION ******************
. , 1	INITIALS AT



	-			-	
LOCATION NOTICE FOR LODE MINING CLAIM			3	SEP	· AR
NOTICE IS HEREBY GIVEN that the Megans Gold	BLM			30	SE
lode mining claim has been located	Date Stamp		A	T	E E
by Steve Karoly whose current mailing			7		7
address is POBOX 74353	-			\$	m
Phoenix, Az 85087					
The general course of this claim is <u>last-west</u>	and it is s	ituated i	n <u>La</u>	. Pa	2
County, Arizona. This claim is 1320 feet in length and 6	00'	_ feet in	width.	This cla	aim runs
from the location monument on which this location notice is posted app	roximatel	y <u>100</u>	fe	et in a	
Last direction to the Last end line and 1220 feet in	a Wes	dire	ection to	o the	
end line. This claim is marked by six monuments, one at	each cor	ner and	one at t	he cen	ter of each
end line of the claim.					_
The location monument on which this notice is posted is situated within				_	
N, Range 12, M, Gila Salt River Base and Meridian, Ariz	zona and	this clair	n encor	npasse	es portions
of the following quarter section (s), section (s), Township (s) and Range					
SW14, Sec. 11, TON, RIZW, 45	1B+1	1	Tarl .		
Gila Salt River Base and Meridian, Arizona.		3			
The locality of this claim with reference to some natural object or perma	nent mor	nument a	nd add	itional i	nformation
(if any) concerning its locality are as follows: about 2500'	H. :	in a	_ no	rth	east
direction from the SW Corner of	Sec	- 11			
		The same of the sa			**************************************
DATED AND POSTED on the ground this 2 nd day of Sept	,	, 20_13			
LOCATOR (s)					

Form MCF100 Revised July 2005

Form MCF100a Revised July 2005 Steve Karolyi P.O Box 74353 Phoenix, AZ 85087



Location Notice for Association Placer Mining Claim

Notice is hereby given that the undersigned have on this 25th day of September, 2013 located a placer mining claim in La Paz County, State of Arizona.

The name of this claim is the **Gold Treasure #4** is situated in the SE ½ of the SE ½ of Section 29, Township 5N., Range 11W., Gila & Salt River Base and Meridian, Arizona.

The locators of this claim are:

Steve Karolyi and Tina Deters

Steve Karolyi P.O. Box 74353 Phoenix, Az. 85087

The locality of this claim with reference to some natural object or permanent monument and additional information concerning its locality are as follows;

Beginning at a wood post where a copy of this notice is posted: then 50 feet north to the center of the north end line, then 660 feet east to the northeast corner, then 1320 feet south to the southeast corner, then 1320 feet west to the southwest corner, then 1320 feet north to the northwest corner, then 660 feet east to the point of beginning.

Dated and posted on the ground this 25th day of September, 2013

Locator(s)

Steve Karolyi

Tina Deters

2013 SEP 30 P 1: 41

B.L.M. AZ STATE OF

	MINING CLAIM MAP	Lada () Place ()
	1 mile	Lode () Placer()
mile	SW NE RE RE RE RE RE RE RE RE RE	B.L.M. AZ STATE OFFICE 2013 SEP 30 P 1: 48 PHOENIX, AZ
	Scale: 1" = 2000 feet 101d Treasure *4 mining claim, Range // W , Gila Inty, Arizona. In monuments used are as follows: 2" X	and Salt River Base and Meridian,
	n degrees and feet between claim corners are	e as depicted on the map.

Form MCF100a
Revised July 2005
This form is available from the Arizona Department of Mines & Mineral Resources and may be reproduced.

DEPARTMENT OF INTERIOR BUREAU OF LAND MANAGEMENT

RUN DATE:

10/30/2013 Page 1 of 1

Input Parameters for Geographic Report with Land

System Id = CR

Admin State = AZ

Geo State =

Casetype Begins With

Case Disp Txt = AUTHORIZED, CANCELLED, EXPIRED, PENDING, REJECTED, RELINQUISHED, VOID, WITHDRAWN

Mer Twp Rng = 14 0050N 0120W

Section = 011, 999

Mtrs =

Commodity =

Commodity Txt =

Pending Org =

Pend Org Decode =

Total Rows Returned:

1

RUN TIME: 02:14 PM

UNITED STATES DEPARTMENT OF INTERIOR
BUREAU OF LAND MANAGEMENT
GEOGRAPHIC REPORT WITH LAND
Sorted by Serial Number

RUN DATE: 10/30/2013

Page 1 of 1

Serial Number:

Adm State: AZ

AZA 035655

Total Case Acres:

3.986

Casetype	Case Disp	14	0050N	0120W	Sect	Sur Typ Sur Num Suff	Subdivision	Act Pend
380913	EXPIRED				011	ALIQ	S2SWSE;	

DEPARTMENT OF INTERIOR BUREAU OF LAND MANAGEMENT

RUN DATE: 10/30/2013 Page 1 of 1

Input Parameters for Geographic Report with Land

System Id = CR

Admin State = AZ

Geo State =

Casetype Begins With

Case Disp Txt = AUTHORIZED, CANCELLED, EXPIRED, PENDING, REJECTED, RELINQUISHED, VOID, WITHDRAWN

Mer Twp Rng = 14 0050N 0110W

Section = 029,999

Mtrs =

Commodity =

Commodity Txt =

Pending Org =

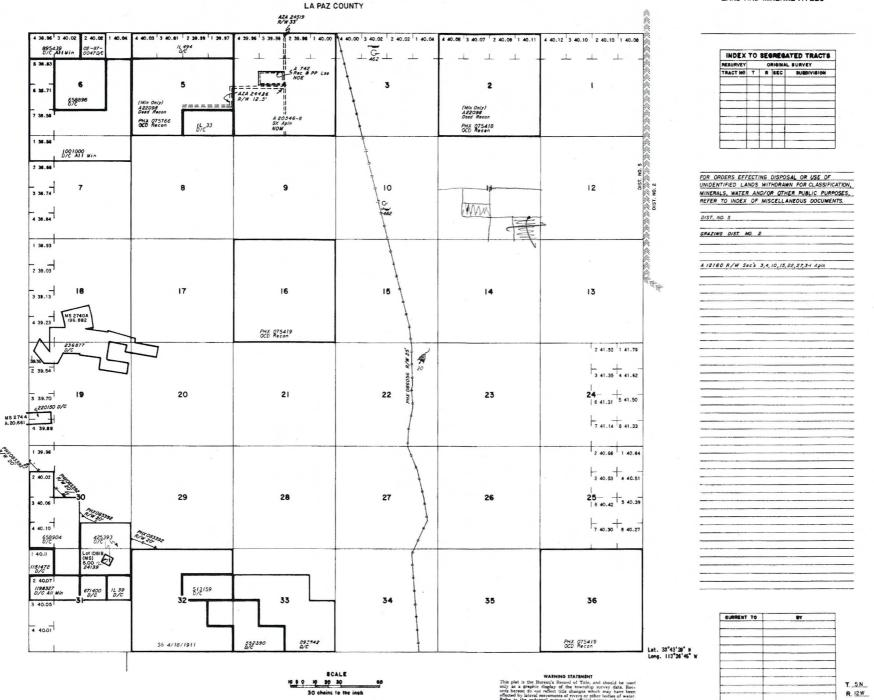
Pend Org Decode =

Total Rows Returned:

0

TOWNSHIP 5 NORTH RANGE 12 WEST OF THE GILA AND SALT RIVER MERIDIAN, ARIZONA

STATUS OF PUBLIC DOMAIN LAND AND MINERAL TITLES



TOWNSHIP 5 NORTH RANGE 11 WEST OF THE GILA AND SALT RIVER MERIDIAN, ARIZONA

LA PAZ COUNTY LAKE HAVASU / HASSAYAMPA FIELD OFFICE

40.05 3	43.85 2 43.85 1 43.84	4 43.93 3 44,10 2 44,28 1 44,45		4 45.13 3 45.17 2 45.19 1 45.23	4 45.20 3 45.11 2 45.03 1 44.94	4 44.88 3 44.83 2 44.79 1 44.74
36.57		_ + + -				AZA 25478 Hit Harouchola MUns Ridns
36.61	6	5	4	3	2	Mtns Rons
36.66					PHX 077470 SX Welver All Milh SG 9/10/1945	
36.71			F		All Min SG 9/10/1945	
36.77						
36.83	7	8	9	10	11	12
36.89			AZA 29493 Community Pit			
36.94			Community Pit			
37.00			SEE SUPPLEMENTAL PLAT NO 1			
37.04	18	17	16	15	14	13
37.10						
57.24						
37.48	, was a second					
37.72	19	20	21	22	23	24
37.96						
58.10		;				
38.16						
58.20	30	29	- 28	27	26	25
38.26			-			
38.23		PHX 077474 SX Wolver All Min				
38.12		All Min PHX 077470 SX Buller All Min				
38.01	31	32 32	33	34	35	36
36.55	39.09 6 39.48 7 39.67	1 39.81 2 39.92 3 40.02 4 40.13 PHX 077471 SX Notice All Min	1 40.23 12 40.32 3 40.42 4 40.51	1 40.62 2 40.76 3 40.88 4 41.02	1 41.14 12 41.27 3 41.09 4 49.63	1 40.35 2 40.25 3 40.15 4 40.05 PHOY 077477 SX Molver All Min
	LAKE HAVASU . HA	ISSA YAMPA	· · · · · · · · · · · · · · · · · · ·			

SCALE in chains
10 5 0 10 20 30 60

STATUS OF PUBLIC DOMAIN LAND AND MINERAL TITLES

RESURVEY			ORIGIN	AL SURVEY
TRACT NO	T	R	SEC	SUBDIVISION
		-	+	
_	_	-	\vdash	
			+	

FOR ORDERS AFFECTING DISPOSAL OR USE OF UNIDENTIFIED LANDS WITHDRAWN FOR CLASSIFICATION, MINERALS, WATER AND/OR OTHER PUBLIC PURPOSES, REFER TO INDEX OF MISCELLANEOUS DOCUMENTS.

Grazing Dist No 2	
MDS 352 NW	

33'43'29"N

113'20'30"W

MARMING STATEMENT
This plot is the Bureau's Record of Title, and should be used only os a gropik disciply of the toernish survey date. Records heren on our reflect title changes which may have been effected by lateral movements of rivers or other bodies of water. Refer to the coadstral surveys for official survey information.

GSR Mer CURRENT TO T__ 5 N 2-26-2010 R 11 W